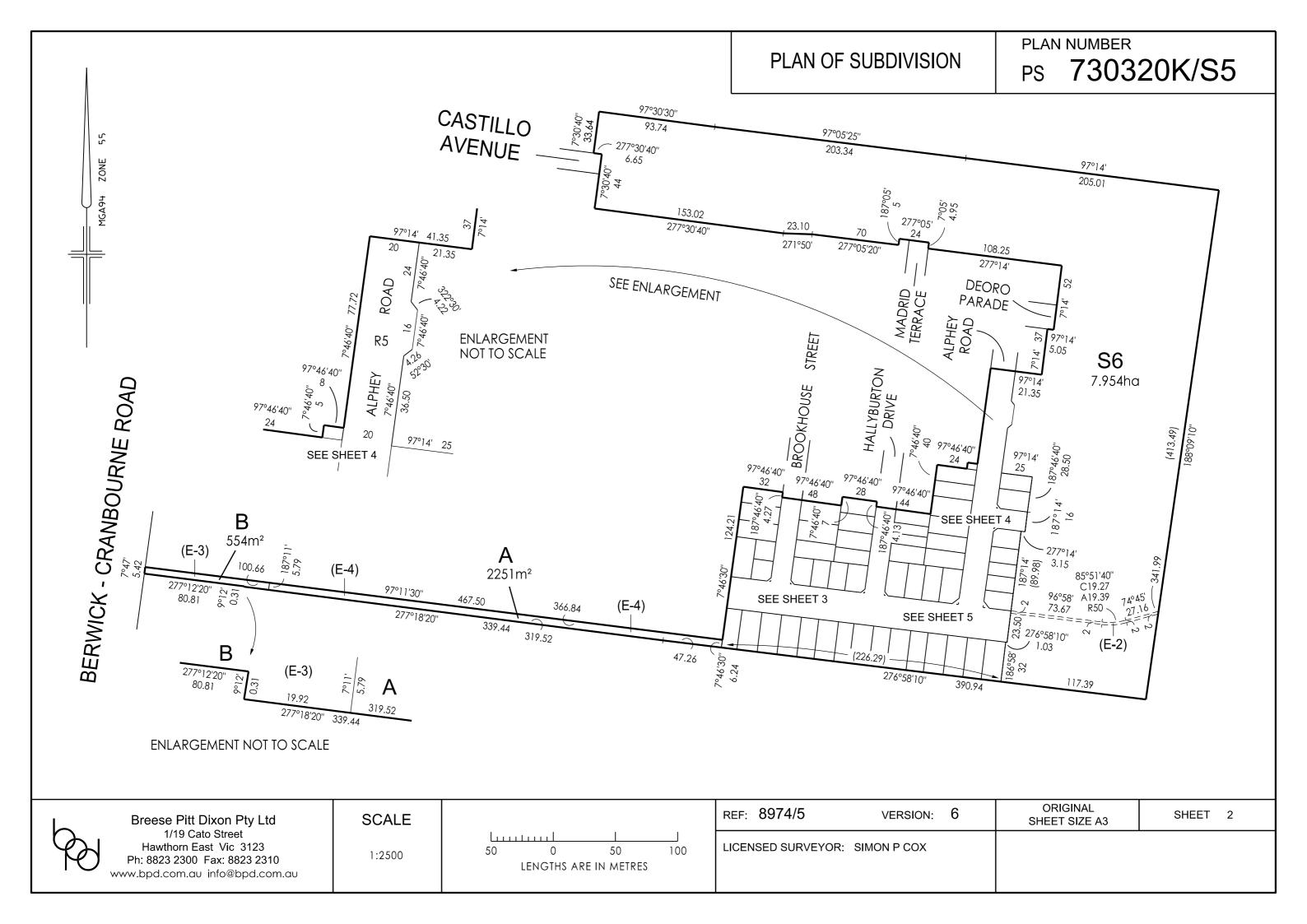
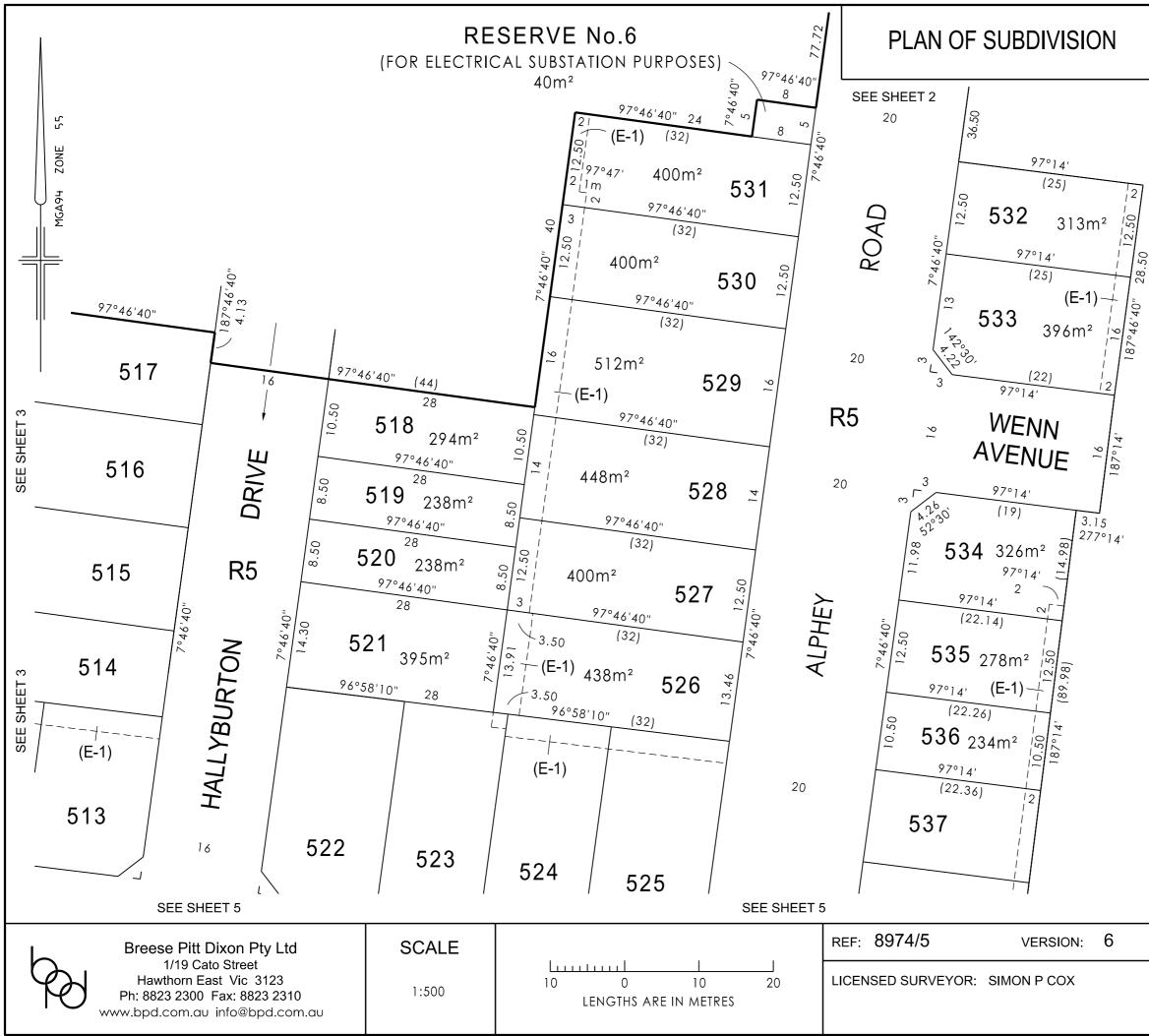
				ISE ONLY				
			EDITI	ON	PS 73	30320K/S5		
LOCATION OF	- LAND			COUNCIL NAME: CAS				
PARISH:	CRANBOURNE							
TOWNSHIP:								
SECTION:								
CROWN ALLOTME	NT:							
CROWN PORTION:	41 (PART)							
TITLE REFERENCE	S: VOLUME FOLIO							
LAST PLAN REFER	LOT S5 ON PS73032	0K/S4						
POSTAL ADDRESS (at time of subdivis								
MGA 94 CO-ORDIN (of approx. centre c		ONE: 55 ATUM: GDA94						
VES	TING OF ROADS OR RE	SERVES			NOTATIONS			
			ON					
ROAD F RESERVE			CE PTY LTD	TANGENT POINTS ARE	SHOWN THUS: ——+_	`		
				TOTAL ROAD AREA: 1.	233ha			
	NOTATIONS			NONE OF THE EASEMENTS AND RIGHTS MENTIONED IN SUB-SECTION (2) OF SECTION 12 OF THE SUBDIVISION ACT 1988 ARE IMPLIED OVER ANY OF THE LAND IN THIS PLAN.				
DEPTH LIMITATION	I DOES NOT APPLY			-				
	N IS BASED ON SURVEY VIDE AP				ICLUSIVE) HAVE BEEN	OMITTED FROM THIS PLAN.		
PM96 & PM103.	BEEN CONNECTED TO PERMANE	NT MARKS No	(s). PM12,	FURTHER PURPOSE OF REMOVE PART OF EAS PS730320K/S4 THAT LIE	EMENT (E-1) AND (E-2)			
STAGING THIS IS A STAGED	SUBDIVISION PLANNING PERMIT	No. PLNA00753	3/14.	AUTHORITY TO EXPUN BY AGREEMENT.	GE EASEMENT:			
	LOTS ON THIS FOR DETAILS OF OWNERS CORP IERS CORPORATION SEARCH REI	ORATION(S) IN	NCLUDING; F		AND ENTITLEMENT AN			
EST	ATE: DELARAY STAGE:	5	AREA:	3.373ha No. OF	L OTS: 53	MELWAY: 135:A:5		
		EAS	EMENT IN	FORMATION				
EASEMENT	LEGEND: A - APPURTENAN			G EASEMENT R - EN		х ,		
REFERENCE	PURPOSE		WIDTH METRES)	ORIGIN		AND BENEFITED R IN FAVOUR OF		
(E-1)	DRAINAGE	s	EE PLAN	PS730320K	CASEY CITY CO	DUNCIL		
(E-1)	SEWERAGE	s	EE PLAN	PS730320K	SOUTH EAST W	ATER CORPORATION		
(E-2)	SEWERAGE	S	EE PLAN	PS730320K	SOUTH EAST W	ATER CORPORATION		
(E-3)	CARRIAGEWAY	S	EE PLAN	M485962M	VOL 9705 FO	VOL 9705 FOL 352		
(E-3)	CARRIAGEWAY	s	EE PLAN	ANY EASEMENT	SEE VOL 6257	SEE VOL 6257 FOL 314		
(E-4)	CARRIAGEWAY	S	EE PLAN	M485962M	VOL 9705 FO	VOL 9705 FOL 352		
	Breese Pitt Dixon Pty Ltd		74/5	VERSION: 6	ORIGINAL SHEET	SHEET 1 OF 8 SHEET		
Per ₽	1/19 Cato Street Hawthorn East Vic 3123 h: 8823 2300 Fax: 8823 2310 /.bpd.com.au info@bpd.com.au			: SIMON P COX	SIZE A3			
CHECKED D.SMALE	· · ·							





(E-4) (E-4)	276°58'10"	<u>14</u> 390.94		00m² 512m 2.50 16	ר ²
Breese Pitt Dixon Pty Ltd	SCALE 1:500	LI 10 0 10] 20	ORIGINAL SHEET SIZE A3	SHEET 3
Hawthorn East Vic 3123 Ph: 8823 2300 Fax: 8823 2310 www.bpd.com.au info@bpd.com.au		LENGTHS ARE IN METRES		REF: 8974/5	version: 6

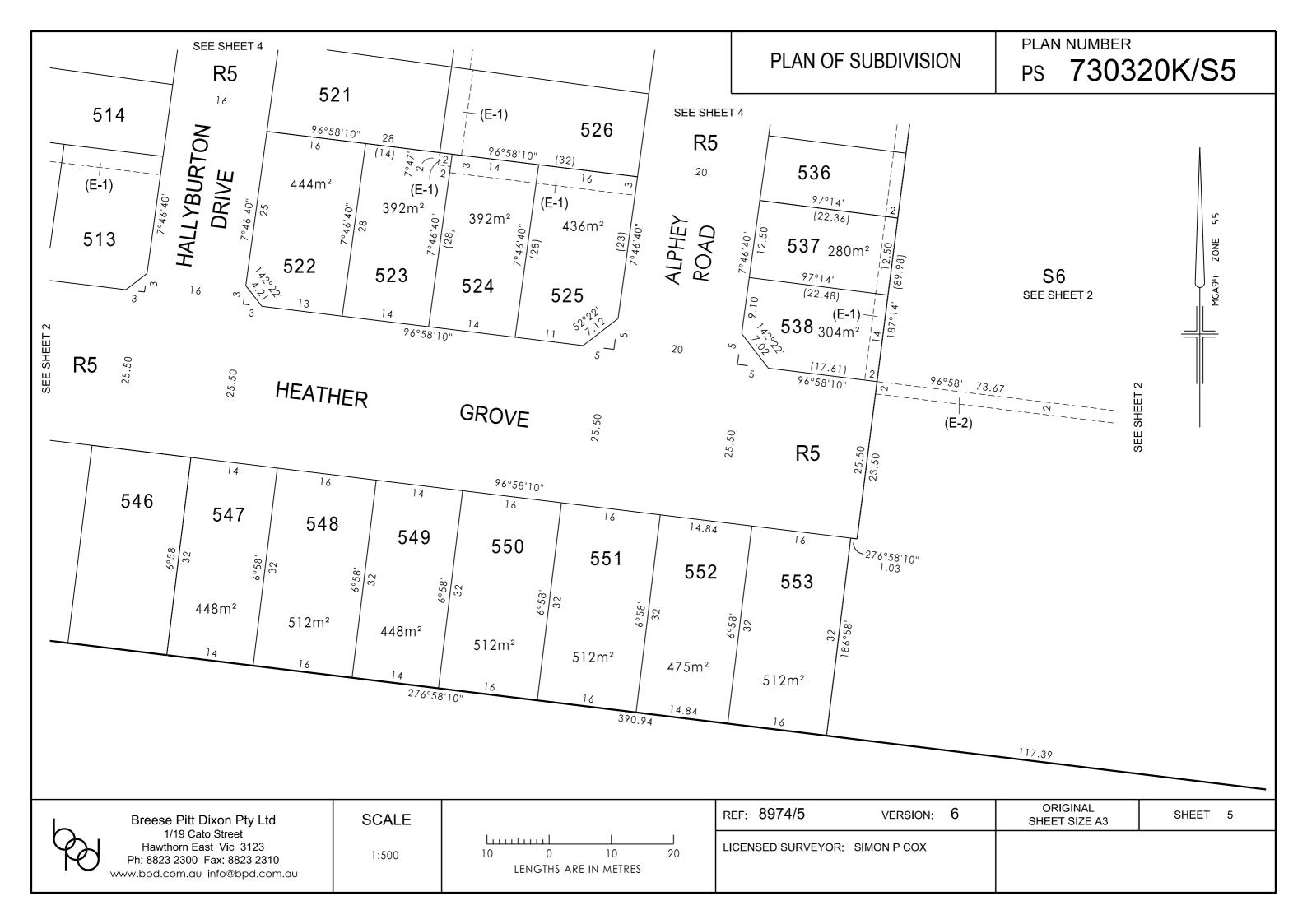


PLAN NUMBER PS **730320K/S5**

> S6 SEE SHEET 2

ORIGINAL SHEET SIZE A3	SHEET

4



SUBDIVISION ACT 1988 CREATION OF RESTRICTION

Upon registration of this plan, the following restriction is to be created.

Land to benefit:	Lots 501 to 553 (both inclusive).

Land to be burdened: Lots 501 to 553 (both inclusive).

For the purpose of description:

- (i) Primary frontage means
 - (A) In the case of a lot where only one boundary of that lot abuts a road, the boundary that abuts the road.
 - (B) In the case of a corner lot where two boundaries of a lot abut a road, the boundary with the greater offset on the building envelopes within the Delaray Building Design Guidelines.

Description of Restriction:

The registered proprietor or proprietors for the time being of a lot on this plan of subdivision his/her heirs, executors, administrators and transferees shall not at any time on the said lot or any part or parts thereof;

- (i) Build or cause to be built or allow to be built or allow to remain more than one private dwelling (which expression shall include a house, apartment, unit or flat);
- (ii) Build or cause to be built or allow to be built or allow to remain a dwelling or any other improvements, or carry out cause to be carried out or allow to be carried out any building or construction works on the lot prior to 1 January 2025 unless:
 - (A) copies of building plans, elevations, roof plan, site plan (incorporating setback from all boundaries, building envelope, existing contour, proposed finished floor levels and site levels, all proposed driveways and paths, details of fences and outbuildings and landscaping) and schedule of external colours and materials ("plans") have been submitted to the Design Assessment Panel care of Stephan P Kosa & Associates Pty Ltd PO Box 356 Mont Albert Vic 3127 (email dap@kosaarchitects.com.au) or such other entity as may be nominated by the Design Assessment Panel from time to time;
 - (B) the plans comply with the Delaray Building Design Guidelines, a copy of which can be obtained from website at www.delaray.com.au/guidelines.htm
 - (C) the Design Assessment Panel or such other entity as may be nominated by the Design Assessment Panel from time to time has given its written approval to the plans as being in accordance with the "Delaray Building Design Guidelines" prior to the commencement of works;

				CONTI SEE SH		
		SCALE		ORIGINAL SHEET SIZE A3	SHEET 6	
lh.	Breese Pitt Dixon Pty Ltd 1/19 Cato Street			REF: 8974/5	VERSION: 6	
	Hawthorn East Vic 3123 Ph: 8823 2300 Fax: 8823 2310 www.bpd.com.au info@bpd.com.au	LICENSED SUR	VEYOR: SIMON P COX			

CREATION OF RESTRICTION (CONTINUED)

- (iii) Build or cause to be built or allow to be built or allow to remain a dwelling with a floor area of less than:
 - (A) 150 square metres in the case of a lot having an area of 500 square metres or greater; or
 - (B) 110 square metres in the case of a lot having an area of less than 500 square metres, excluding terrace allotments.
 - (C) 85 square metres in the case of terrace allotments as defined in the Design Guidelines. For the purpose of calculating the floor area of a dwelling-house the area of the garages, terraces, pergolas or verandahs shall be excluded.
- (iv) Build or cause to be built or allow to be built or allow to remain a garage;
 - (A) Which contains a garage door or doors of which the garage opening/s occupy more than 40% of the width of the primary frontage unless in the case of dwellings of two or more storeys on lots between 250 square metres and 300 square metres whereby the garage opening must not exceed 30% of the area of the front facade of the dwelling, with the area of the front facade measured from a two dimensional elevation plan excluding any roof area of the dwelling.
 - (B) Which is sited closer to the primary frontage than the dwelling-house or 5.5 metres which ever is the greater, Except in the case of Lots 504 and 505 where the garage must not be setback between 3.0 metres and 5.0 metres from the primary frontage.
- (v) Build or cause to be built or allow to be built or allow to remain any fencing:
 - (A) Along a front street boundary; and
 - (B) Between the front street boundary and the building line; and
 - (C) Upon a side or rear boundary of a lot except a fence:
 - (a) Which is constructed of timber palings with exposed posts capped across the top of the palings; and
 - (b) Which does not exceed 1.8 metres in height excluding a screen erected to meet the requirements of Part 4 of the Building Regulations 2006 in relation to overlooking.
- (vi) In the case of lots less than 250 square metres any dwelling unless in accordance with the small lot housing code or unless a specific planning permit for the said dwelling has been obtained from Casey City Council.
- (vii) Use the said lot in any way that is not in accordance with the "Delaray Building Design Guidelines."

	SCALE		ORIGINAL SHEET SIZE A3	SHEET 7
Breese Pitt Dixon Pty Ltd 1/19 Cato Street			REF: 8974/5	VERSION: 6
Hawthorn East Vic 3123 Ph: 8823 2300 Fax: 8823 2310 www.bpd.com.au info@bpd.com.au	LICENSED SUR	VEYOR: SIMON P COX	SHEET SIZE A3 SHEE	

OWNERS CORPORATION SCHEDULE

PS730320K/S5

Owners Corp	poration No.			1					Plan No.	PS7303204	<th></th>	
Land affected by Owners Corporation:			Lots: All of the lots in the table below				N					
			Common Pre	Common Property No.: No. 1								
Limitations of	Unlimited											
Notations												
(BI) DENOTE	S - (BOTH INCL	USIVE)										
			Lot Ent	titlement and Lo	ot Liability					Total	8920	2231
Lot	Entitlement	Liability	Lot	Entitlement	Liability		Lot	Entitlement	Liability	Lot	Entitlement	Liability
101 TO 129			535	10	10							
(B1)	290	290	536	10	10							
(STAGE 1)			537 538	10 10	10 10							
201 TO 237			538	10	10							
(B1)	370	370	540	10	10							
(STAGE 2)			541	10	10							
			542	10	10							
301 TO 359			543	10	10							
(BI)	590	590	544	10	10							
(STAGE 3)			545 546	10	10							
401 TO 445			546 547	10 10	10 10							
(B1)	450	450	548	10	10							
(STAGE 4)			549	10	10							
,			550	10	10							
501	10	10	551	10	10							
502	10	10	552	10	10							
503	10 10	10	553	10	10							
504 505	10 10	10 10	S6	6690	1							
505 506	10 10	10	50	6690	1							
507	10	10										
508	10	10										
509	10	10	1									
510	10	10	1									
511	10	10										
512 512	10 10	10 10	1									
513 514	10 10	10 10	1									
514 515	10 10	10	1									
516	10	10	1									
517	10	10										
518	10	10										
519	10	10										
520 521	10 10	10 10										
521 522	10 10	10 10	1									
522 523	10 10	10	1									
524	10	10										
525	10	10	1									
526	10	10	1									
527	10	10	1									
528	10	10										
529 520	10 10	10	1									
530 531	10 10	10 10	1									
531 532	10 10	10 10	1									
533	10	10	1									
534	10	10	1									
1		e Pitt Dixon F	Ptv Ltd		REF: 8974/	/5		ORIG	INAL SHEET SI	IZE A3	SHE	ET 8
h		1/19 Cato Street						I				
Y	. Hawt	horn East Vic	3123		SURVEYOF	R: SIN	MON P COX					
K.		3 2300 Fax: 88				RSIO						
TC	Ph: 8823		23 2310									