

This note is an integral part of this plan/data. Reproduction of this plan or any part of it without this note being included in full will render the information shown on such reproduction invalid & not suitable for use. Disclaimer - Marshal therefore disclaims any liability whatsoever & howsoever caused for loss or damage arising from a third party's misuse of the plan/data (whether inadvertent or not) caused by the failure to inform any such third party of the limitations which apply to the information contained in this plan/within the accompanying data.

tatus :

## TRILLIUM ESTATE



## **FLP STAGE 14A**

DRAWING INDEX
DRAWING TITLE
LOCALITY PLAN & SHEET INDEX
TYPICAL CROSS SECTIONS
LOT LAYOUT PLAN & DIMENSIONS
DETAIL PLAN & SERVICE OFFSET TABLE
TURNING TEMPLATES
PARKING PLAN

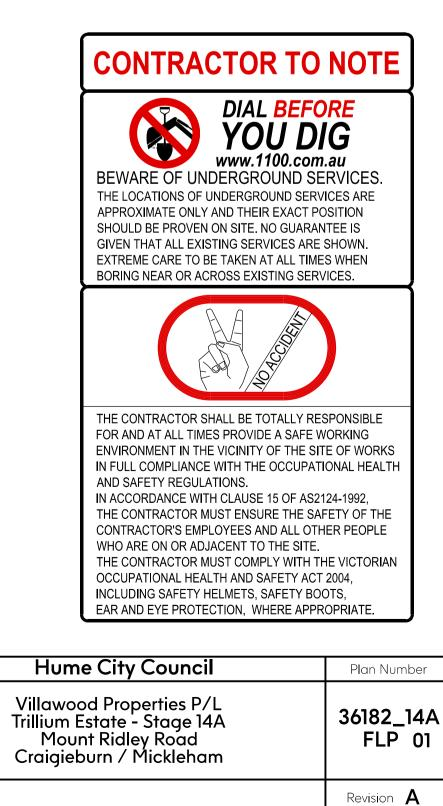
F	or	Ap	pro	val

		Localit	y Plan		<ul> <li>ISO 9</li> <li>AS/N</li> <li>Endors</li> <li>Intergri</li> <li>Manadors</li> <li>System</li> </ul>
25	0	50	100	150m	✓ Endors
		Scale 1:25	00 @ A1		System
		Scale 1:50			Filename: I

SO 9001	Project No. 3	6182		Scale:	As Shown
AS/NZS 4801 ndorsed ntergrated	Drawn:	J.T.W	Date: 07/06/2021	Date Printed:	20/07/20
	Designed:	S.B	Date: 07/06/2021	Level Data:	Ltopo.dgr
1anagement ystem	Authorised:	D.M.R	Date: 07/06/2021	Datum:	AHD
me: K:\36182\3618	32_14A\Engineering\F	LP\36182_1	4A_FLP01.dgn		



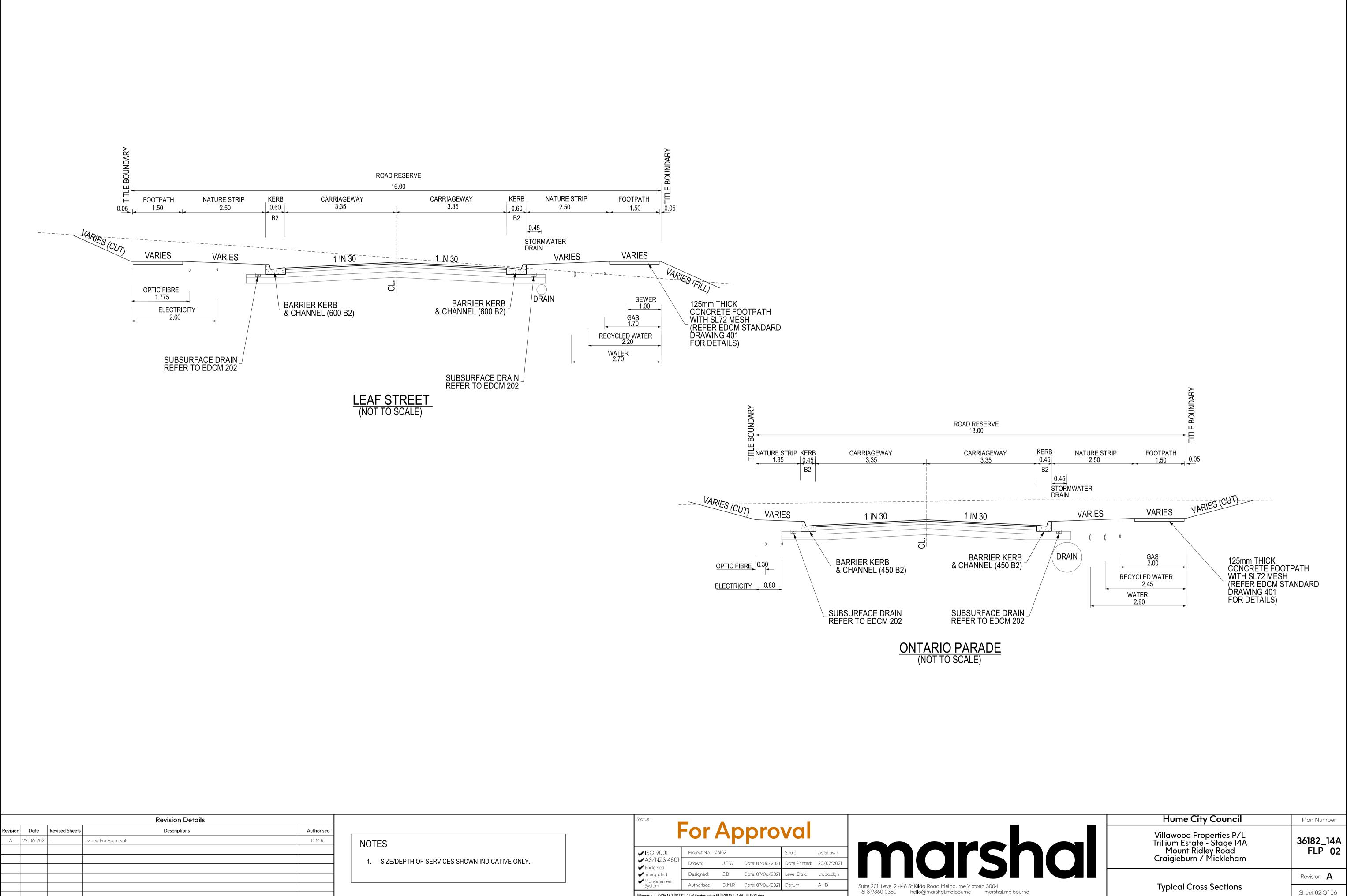






Locality Plan & Sheet Index

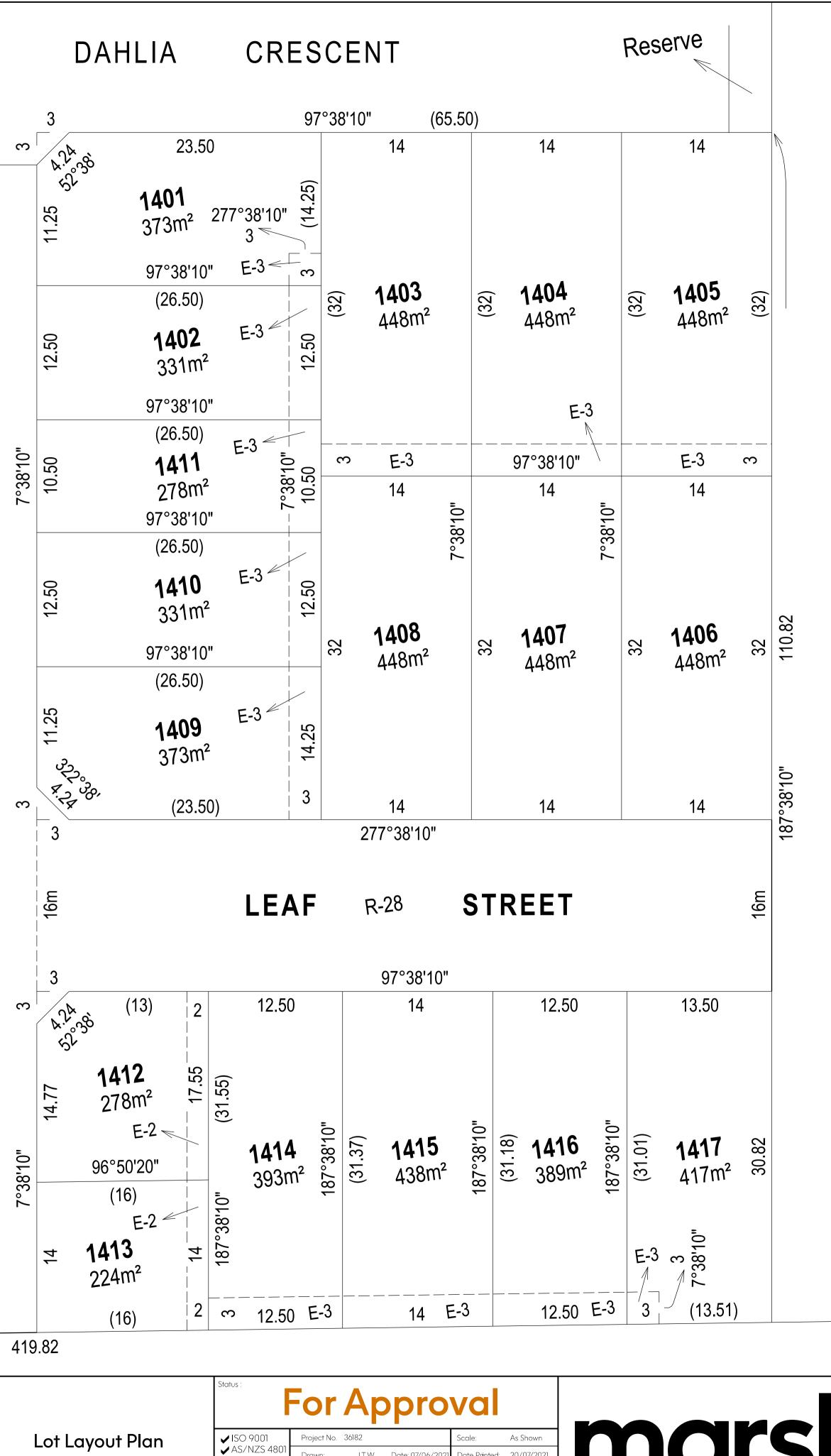
Sheet 01 Of 06



This plan (or the data transmitted herewith) has been prepared to facilitate the construction & should not be used for any other purpose. Marshal accepts no responsibility whatsoever for the use of unapproved

	Status : For Approval		Hume City Council Villawood Properties P/L Trillium Estate - Stage 14A
CATIVE ONLY.	ISO 9001Project No. 36182Scale:As ShownAS/NZS 4801Drawn:J.T.WDate: 07/06/2021Date Printed:20/07/2021Endorsed	morsnol	Mount Ridley Road Craigieburn / Mickleham
	✓Intergrated Designed: S.B Date: 07/06/2021 Level Data: Ltopo.dgn		
	✓ Management System Authorised: D.M.R Date: 07/06/2021 Datum: AHD	Suite 201, Level 2 448 St Kilda Road Melbourne Victoria 3004 +61 3 9860 0380 hello@marshal.melbourne marshal.melbourne	Typical Cross Sections
und plans in any construction or far any comm	Filename: K:\36182\36182_14A\Engineering\FLP\36182_14A_FLP02.dgn	2 sophimed against the latest information at construction. Marshal is to be patified immediately of any error or disgrangeou and	the matter received prior to the commencement or continuation of any work
ved plans in any construction or for any comm	rercial purposes. Set-out dimensions of all design lines, grid lines, control lines, recovery marks & bench marks should be verified	a & confirmed against the latest information at construction. Marshal is to be notified immediately of any error or discrepancy and	the matter resolved prior to the commencement or continuation of any work.

	 277°	38'10"	3			
			322°38,	5 3		
			-		97°38'10" 13	c
					2520m²	
marshal						
					PARADE	
			7°38'10"	108.95	R-28	c
					TARIO	
CONTRACTOR TO NOTE					NO	
DIAL BEFORE YOU DIG WWW.1100.com.au BEWARE OF UNDERGROUND SERVICES. THE LOCATIONS OF UNDERGROUND SERVICES ARE APPROXIMATE ONLY AND THEIR EXACT POSITION SHOULD BE PROVEN ON SITE. NO GUARANTEE IS GIVEN THAT ALL EXISTING SERVICES ARE SHOWN. EXTREME CARE TO BE TAKEN AT ALL TIMES WHEN BORING NEAR OR ACROSS EXISTING SERVICES.						c
THE CONTRACTOR SHALL BE TOTALLY RESPONSIBLE						
FOR AND AT ALL TIMES PROVIDE A SAFE WORKING ENVIRONMENT IN THE VICINITY OF THE SITE OF WORKS IN FULL COMPLIANCE WITH THE OCCUPATIONAL HEALTH AND SAFETY REGULATIONS. IN ACCORDANCE WITH CLAUSE 15 OF AS2124-1992, THE CONTRACTOR MUST ENSURE THE SAFETY OF THE CONTRACTOR'S EMPLOYEES AND ALL OTHER PEOPLE WHO ARE ON OR ADJACENT TO THE SITE.					40	
THE CONTRACTOR MUST COMPLY WITH THE VICTORIAN OCCUPATIONAL HEALTH AND SAFETY ACT 2004, INCLUDING SAFETY HELMETS, SAFETY BOOTS, EAR AND EYE PROTECTION, WHERE APPROPRIATE.	 		276°5	50'40	13 )"	4
Revision       Date       Revised Sheets       Descriptions         A       22-06-2021       -       Issued For Approval         Image: A structure of the str	Authorised D.M.R	D Please note th been include proposed/reg proposed/regis existing or cre refer to th	ISCLAIMER: e layout of the d for conver- jistered title to tered easem eated restriction e plan of sub	is she ience oound ents a ons, p divisio	eet has . For aries, and any blease on	2.5



+61 3 9860 0380 hello@marshal.melbourne marshal.melbourne Filename: K:\36182\36182\_14A\Engineering\FLP\36182\_14A\_FLP03.dgn This plan (or the data transmitted herewith) has been prepared to facilitate the construction & should not be used for any other purpose. Marshal accepts no responsibility whatsoever for the use of unapproved plans in any construction or for any commercial purposes. Set-out dimensions of all design lines, grid line arks should be verified & confirmed against the la This note is an integral part of this plan/data. Reproduction of this plan or any part of it without this note being included in full will render the information shown on such reproduction invalid & not suitable for use. Disclaimer - Marshal therefore disclaims any liability whatsoever & howsoever caused for loss or damage arising from a third party's misuse of the plan/data (whether inadvertent or not) caused by the failure to inform any such third party of the limitations which apply to the information contained in this plan/within the accompanying data.

Drawn:

Designed:

Author**i**sed:

🗸 Endorsed

✓ Intergrated

✓ Management System

15m

Scale 1:250 @ A1 Scale 1:500 @ A3

J.T.W Date: 07/06/20

S.B Date: 07/06/20

D.M.R Date: 07/06/2


Date Printed: 20/07/202

Level Data: Ltopo.dgn

atum:

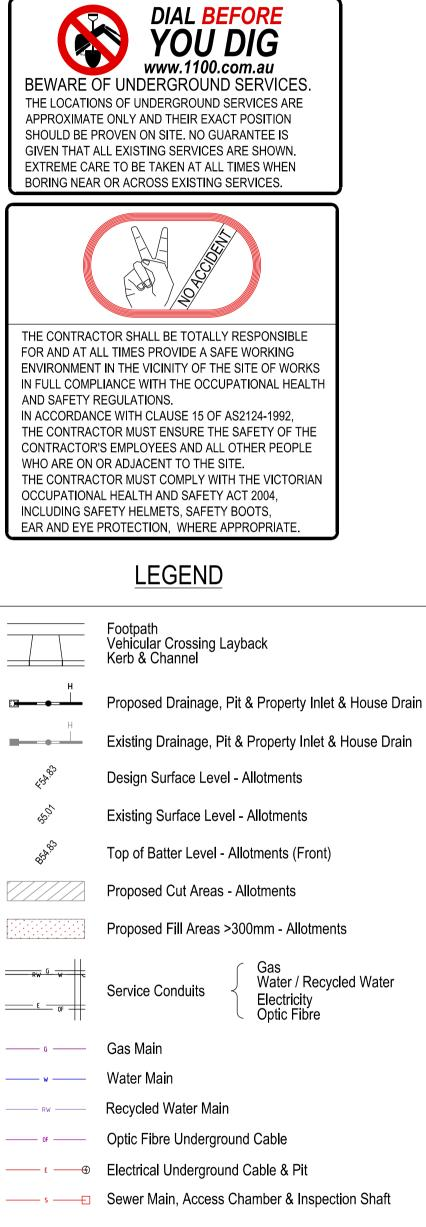
AHD

Suite 201, Level 2 448 St Kilda Road Melbourne Victoria 3004

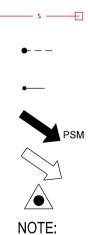


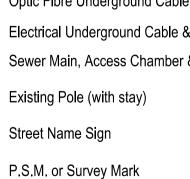
## SERVICE OFFSETS TABLE SERVICE OFFSETS (m) FROM BUILDING LINE (UNLESS NOTED OTHERWISE)

Street	Gas		Gas NDW		Water C		Comms		Elec.		Sewer	
ONTARIO PARADE	Е	2.00	E	2.45	E	2.90	W	0.30	W	0.80	-	-
LEAF STREET	Ν	1.70	Ν	2.20	N	2.70	S	1.775	S	2.60	N	1.00



**CONTRACTOR TO NOTE** 



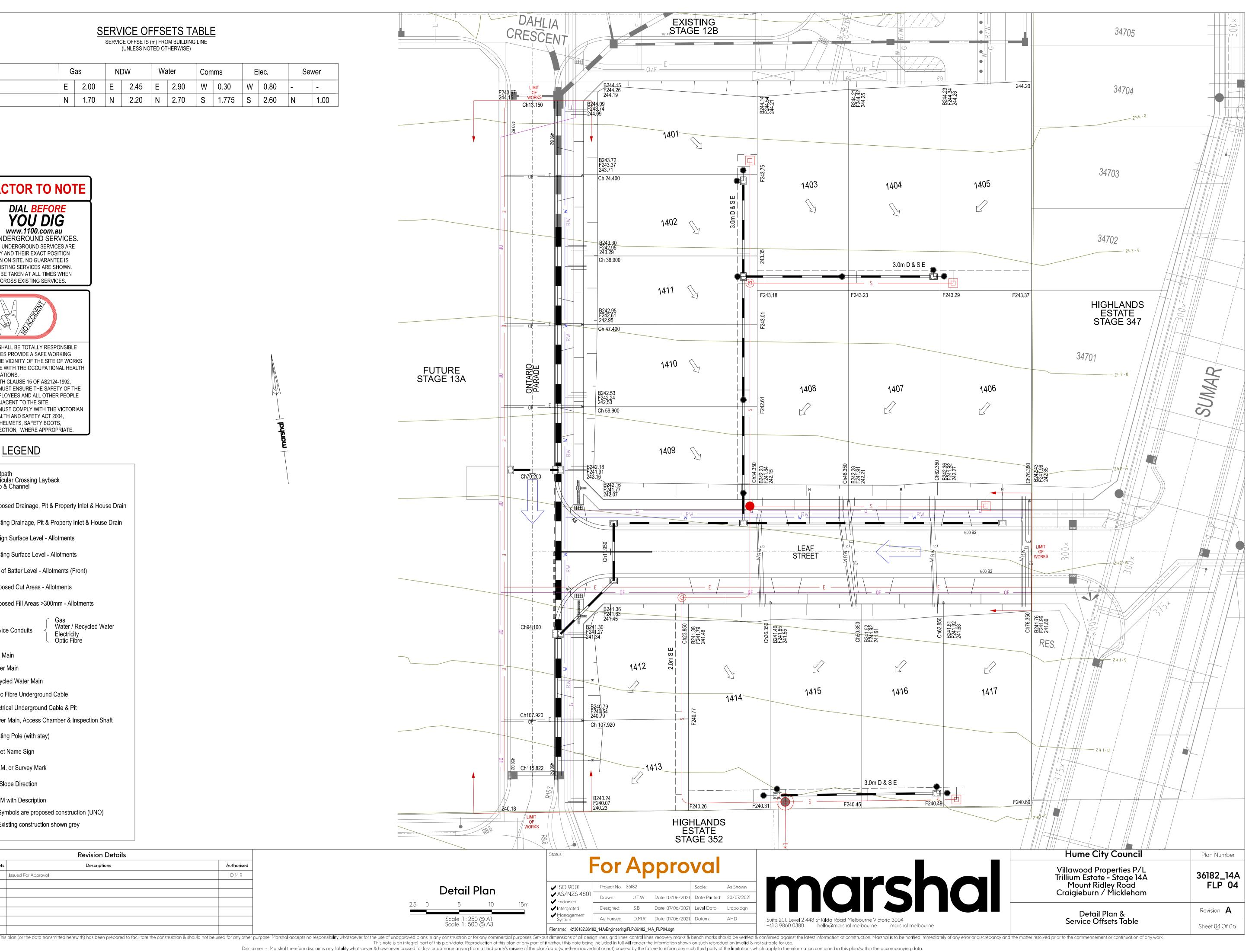


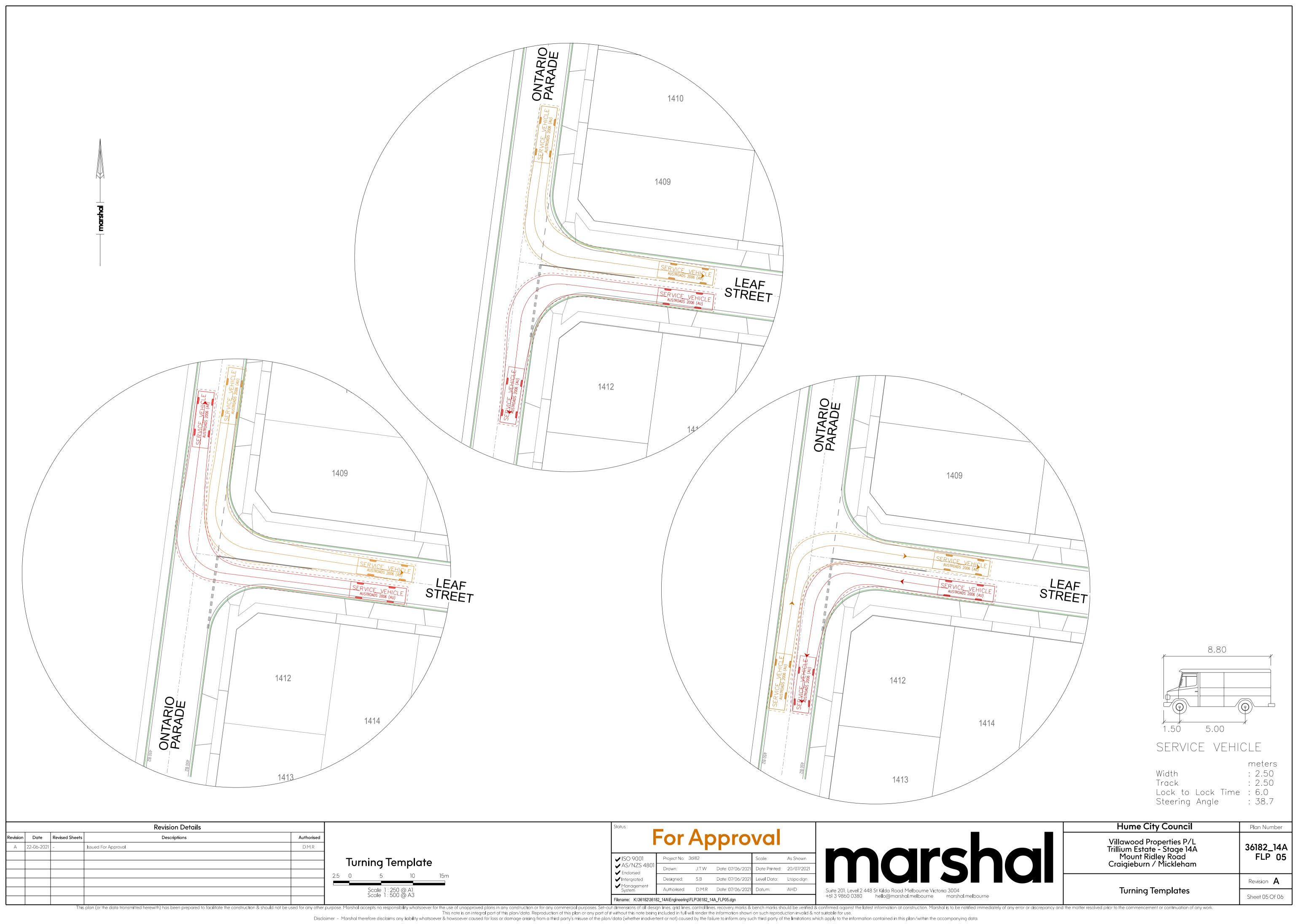
Lot Slope Direction

T.B.M with Description

- 1. Symbols are proposed construction (UNO)
- 2. Existing construction shown grey

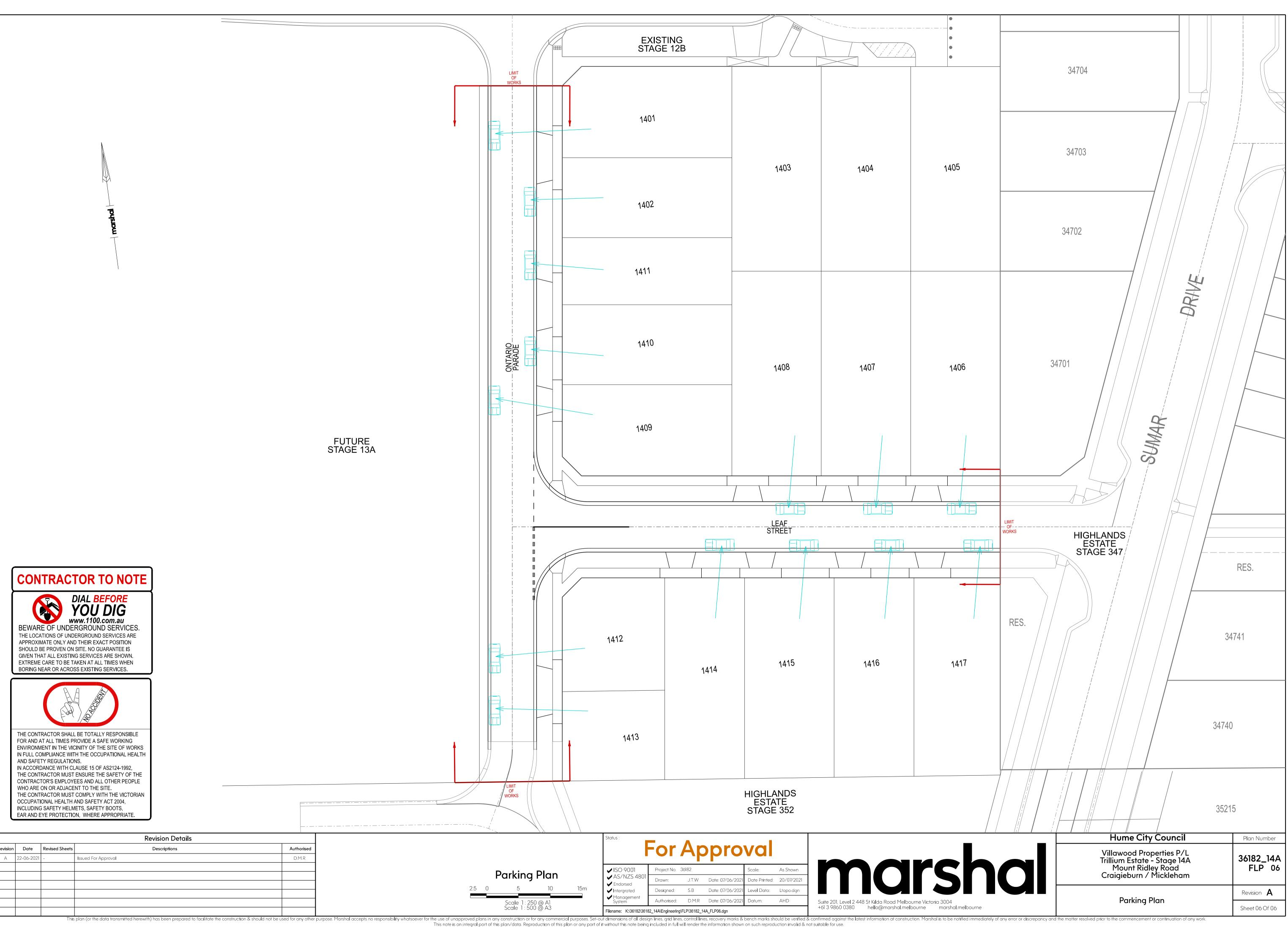
	Revision Details							
Revision	Date	Revised Sheets	Descriptions	Authorised				
А	22-06-2021	-	Issued For Approval	D.M.R				





For Approval									
✓ ISO 9001	Project No. 3	36182		Scale:	As Shown				
<ul> <li>✓ AS/NZS 4801</li> <li>✓ Endorsed</li> <li>✓ Intergrated</li> </ul>	Drawn:	J.T.W	Date: 07/06/2021	Date Printed:	20/07/2021				
	Designed:	S.B	Date: 07/06/2021	Level Data:	Ltopo.dgn				
✓ Management System	Authorised:	D.M.R	Date: 07/06/2021	Datum:	AHD				
Filename: K:\36182\36182_14A\Engineering\FLP\36182_14A_FLP05.dgn									





Disclaimer - Marshal therefore disclaims any liability whatsoever & howsoever caused for loss or damage arising from a third party's misuse of the plan/data (whether inadvertent or not) caused by the failure to inform any such third party of the limitations which apply to the information contained in this plan/within the accompanying data.