Under Section 37 of the Subdivision Act 1988

LUV USE ONLY

EDITION

PLAN NUMBER

PS905192T/S2

LOCATION OF LAND

TARNEIT PARISH:

TOWNSHIP:

SECTION: 8

CROWN ALLOTMENT: A1 (PART)

CROWN PORTION:

TITLE REFERENCES: Vol. Fol.

LAST PLAN REFERENCE/S: PS905192T (LOT S2)

POSTAL ADDRESS: (At time of subdivision) 1071 SAYERS ROAD **TARNEIT**, 3029

MGA94 Co-ordinates (of approx centre of land in plan)

Ε 292 240 5 807 170 **ZONE** 55

Council Name: Wyndham City Council

Council Reference Number: WYS5981/22 Planning Permit Reference: WYP10817/18 SPEAR Reference Number: S193079M

Certification

This plan is certified under section 11 (7) of the Subdivision Act 1988 Date of original certification under section 6 of the Subdivision Act 1988: 14/12/2023

Public Open Space

A requirement for public open space under section 18 or 18A of the Subdivision Act 1988 has been made and the requirement has not been satisfied at Certification

Digitally signed by: Maria Pereira for Wyndham City Council on 24/05/2024

VESTING OF ROADS AND/OR RESERVES

IDENTIFIER COUNCIL/BODY/PERSON ROAD R2 WYNDHAM CITY COUNCIL POWERCOR AUSTRALIA LTD **RESERVE No.3**

LOTS ON THIS PLAN MAY BE AFFECTED BY ONE OR MORE OWNERS CORPORATIONS (SEE OWNERS CORPORATION SEARCH REPORT FOR DETAILS).

NOTATIONS

LOTS 1 TO 1200 (BOTH INCLUSIVE) HAVE BEEN OMITTED FROM THIS PLAN.

LOTS ON THIS PLAN MAY BE AFFECTED BY ONE OR MORE RESTRICTIONS. SEE SHEET 10 FOR FURTHER DETAILS.

NOTATIONS

DEPTH LIMITATION: 15.24m BELOW THE SURFACE.

STAGING: THIS IS A STAGED SUBDIVISION. PLANNING PERMIT No. WYP10817

SURVEY: THIS PLAN IS BASED ON SURVEY.

THIS SURVEY HAS BEEN CONNECTED TO PERMANENT MARKS No(s): PM17 (WERRIBEE) AND PM18, PM134, PM217 & PM760 (TARNEIT) PROCLAIMED SURVEY AREA:

ALAMORA 12

3.927ha

EASEMENTS E-8 TO E-22 (BOTH INCLUSIVE) HAVE BEEN OMITTED FROM THIS PLAN.

LOT S3 IS IN 2 PARTS. OTHER PURPOSE OF THE PLAN:

REMOVAL OF DRAINAGE EASEMENT E-2 ON PS905192T AS AFFECTS NEMI PARADE AND SLOOP STREET ON THIS PLAN.

GROUNDS FOR REMOVAL:

BY AGREEMENT OF ALL INTERESTED PARTIES UPON REGISTRATION OF THIS PLAN PURSUANT TO SECTION 6(1)(k)(iv) OF THE SUBDIVISION ACT 1988.

SIZE: A3

SHEET 1 OF 10

67 LOTS

LEGEND A-Appurtenant Easement E-Encumbering Easement R-Encumbering Easement (Road)

IMPLIED EASEMENTS UNDER SECTION 12(2) OF THE SUBDIVISION ACT 1988 APPLY TO ALL LOTS ON THIS PLAN AND AS SET ASIDE ON LOT A ON PS841640V.

EASEMENT INFORMATION

| AGE SEE PLAN | DC00E103T | | | | | |
|--|--|--|-----------------------------------|--|--|--|
| | PS905192T | WYNDHAI | M CITY COUNCIL | | | |
| AGE SEE PLAN | PS905192T | GREATER WESTERN | N WATER CORPORATION | | | |
| JPPLY SEE PLAN GROUND PIPES) | PS905192T | GREATER WESTERN | N WATER CORPORATION | | | |
| AGE SEE PLAN | PS905192T | WYNDHAP | M CITY COUNCIL | | | |
| AGE SEE PLAN | PS905192T | GREATER WESTERN | N WATER CORPORATION | | | |
| AGE SEE PLAN | PS905192T | WYNDHAI | M CITY COUNCIL | | | |
| AGE SEE PLAN | PS905192T | GREATER WESTERN | N WATER CORPORATION | | | |
| AGE SEE PLAN | THIS PLAN | MYNDHAN | WYNDHAM CITY COUNCIL | | | |
| AGE SEE PLAN | THIS PLAN | GREATER WESTERN | GREATER WESTERN WATER CORPORATION | | | |
| AGE SEE PLAN | THIS PLAN | WYNDHAP | M CITY COUNCIL | | | |
| AGE SEE PLAN | THIS PLAN | GREATER WESTERN | N WATER CORPORATION | | | |
| AGE MAINTENANCE OODWAY AND ECIFIED AND ORANDUM OF DNS NO. AA2741 | PS905192T THIS PLAN | WYNDHAM CITY COUNCIL | | | | |
| E O | ECIFIED AND DRANDUM OF NS NO. AA2741 | ECIFIED AND DRANDUM OF NS NO. AA2741 | ECIFIED AND DRANDUM OF | | | |



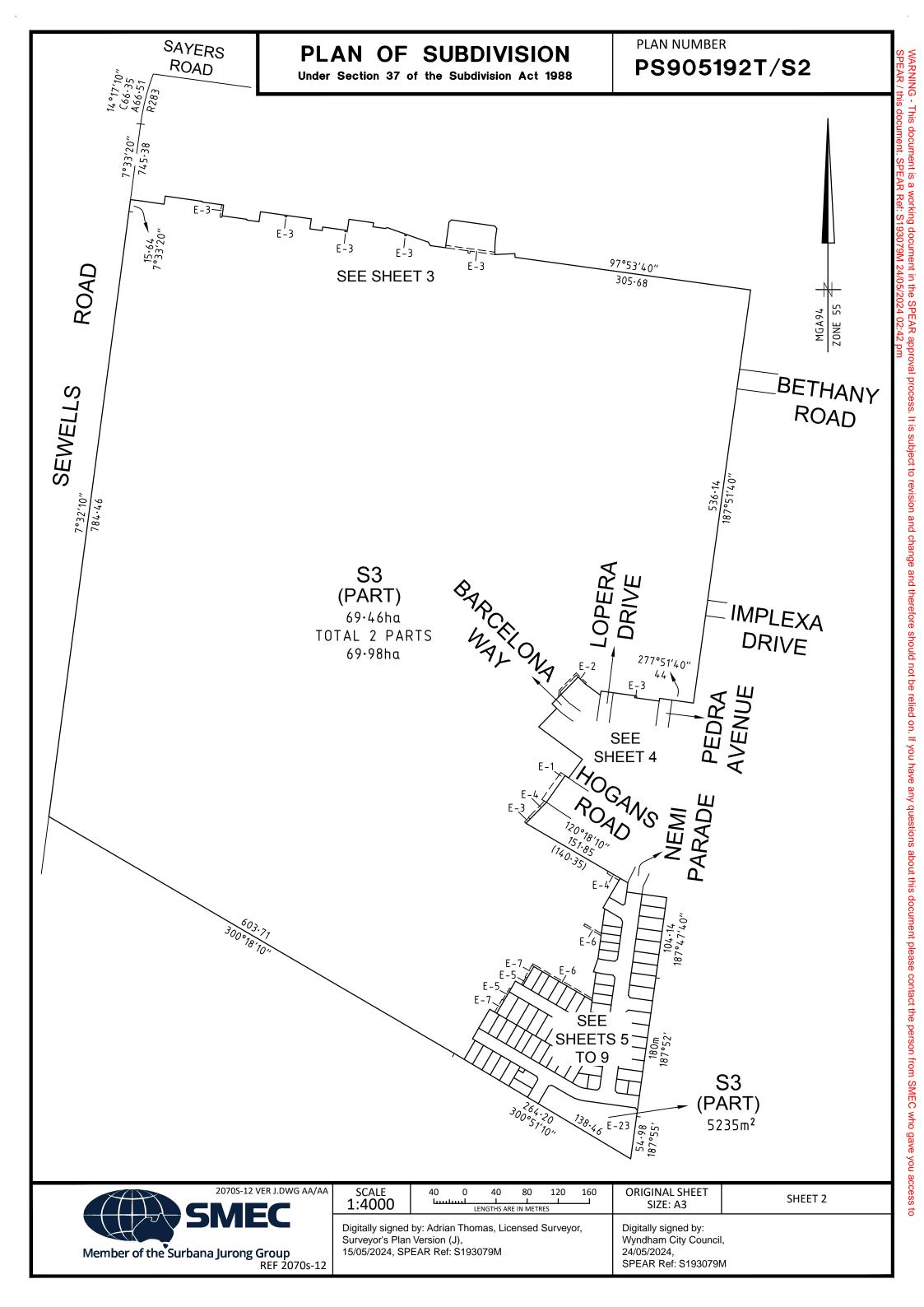
Member of the Surbana Jurong Group Melbourne Survey T 9869 0813

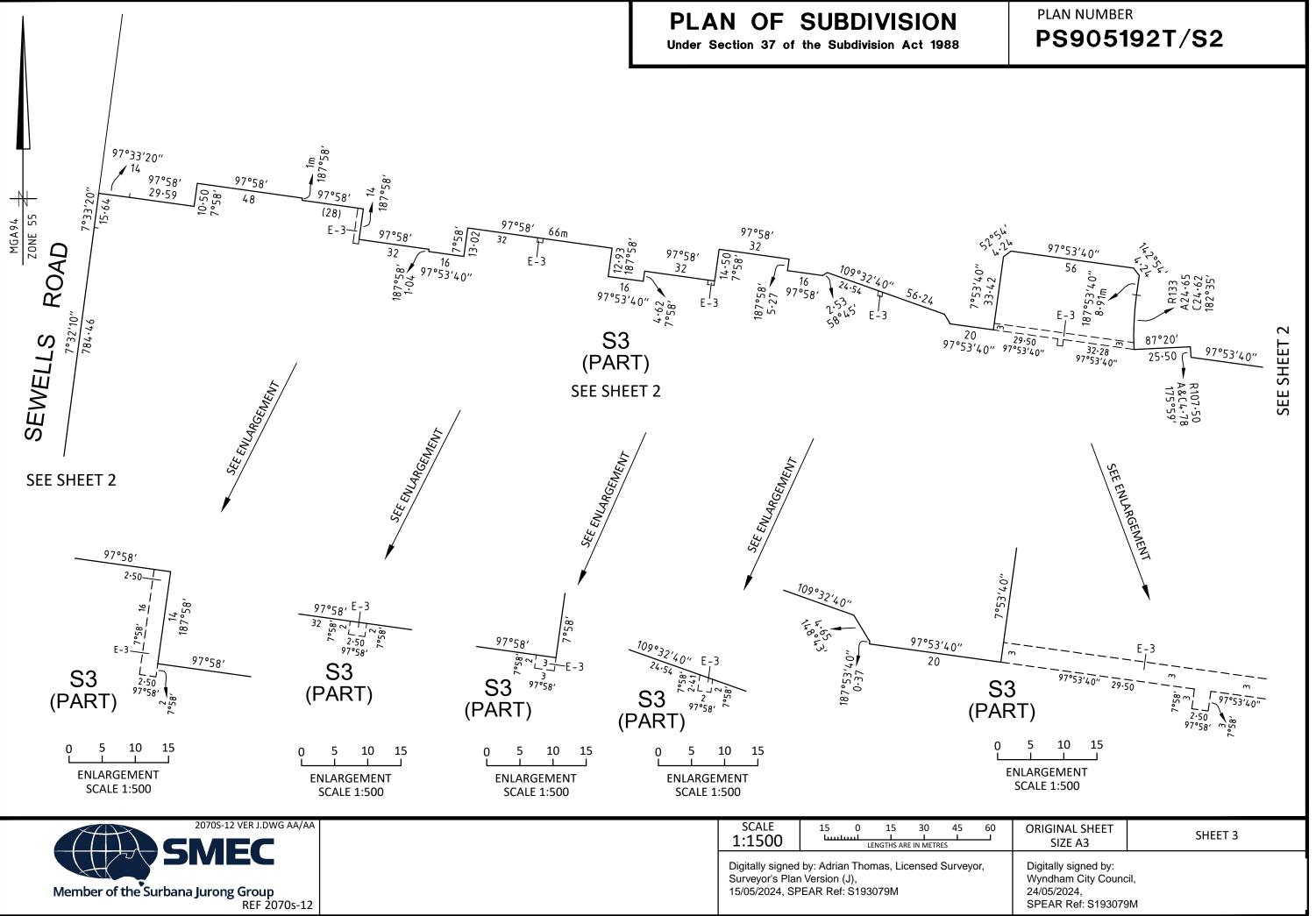
Digitally signed by: Adrian Thomas, Licensed Surveyor,

Surveyor's Plan Version (J), 15/05/2024, SPEAR Ref: S193079M

SURVEYOR REF:

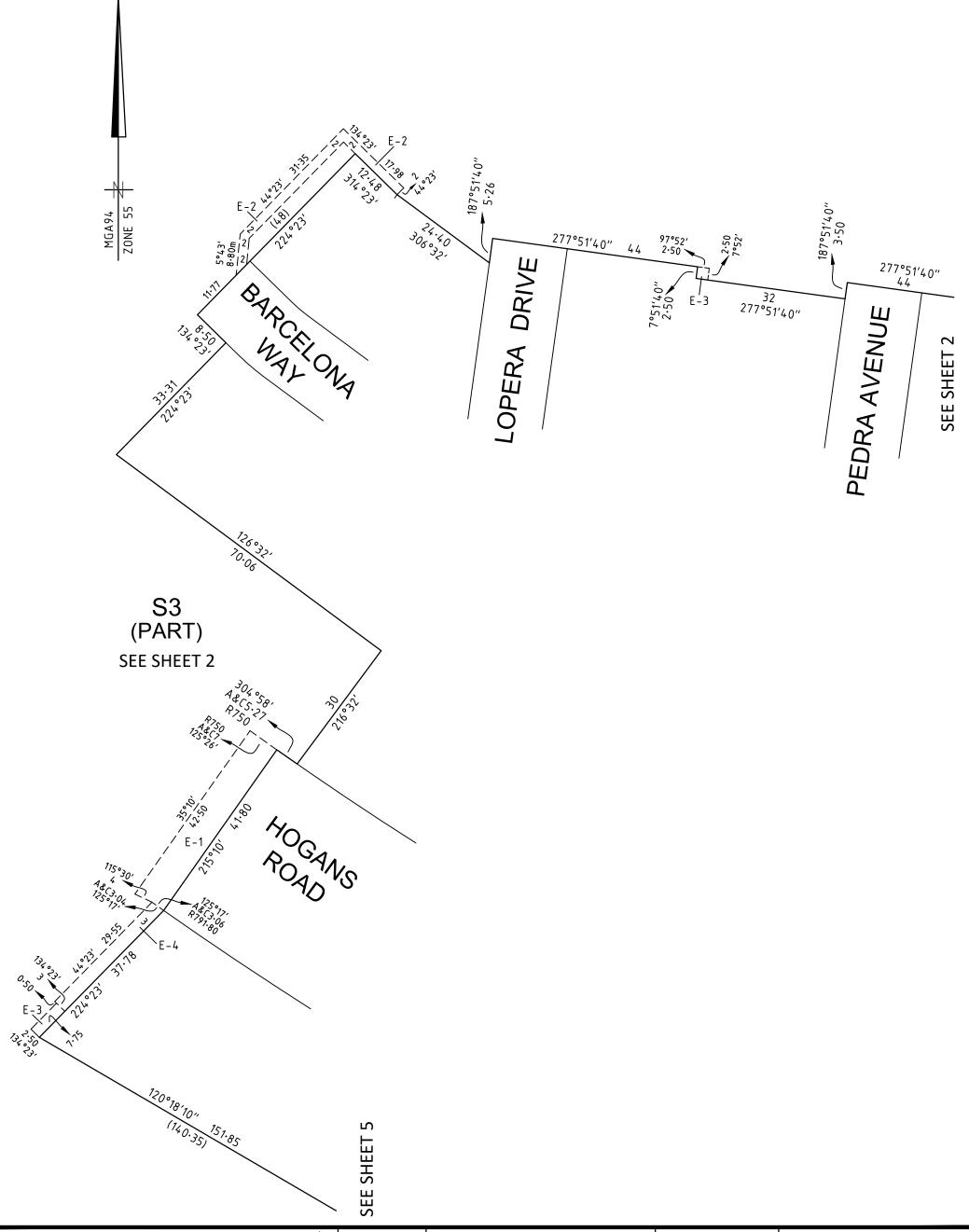
2070s-12





Under Section 37 of the Subdivision Act 1988

PLAN NUMBER
PS905192T/S2





| SCALE | |
|-------|--|
| 1:750 | |

7.5 0 7.5 15 22.5 30

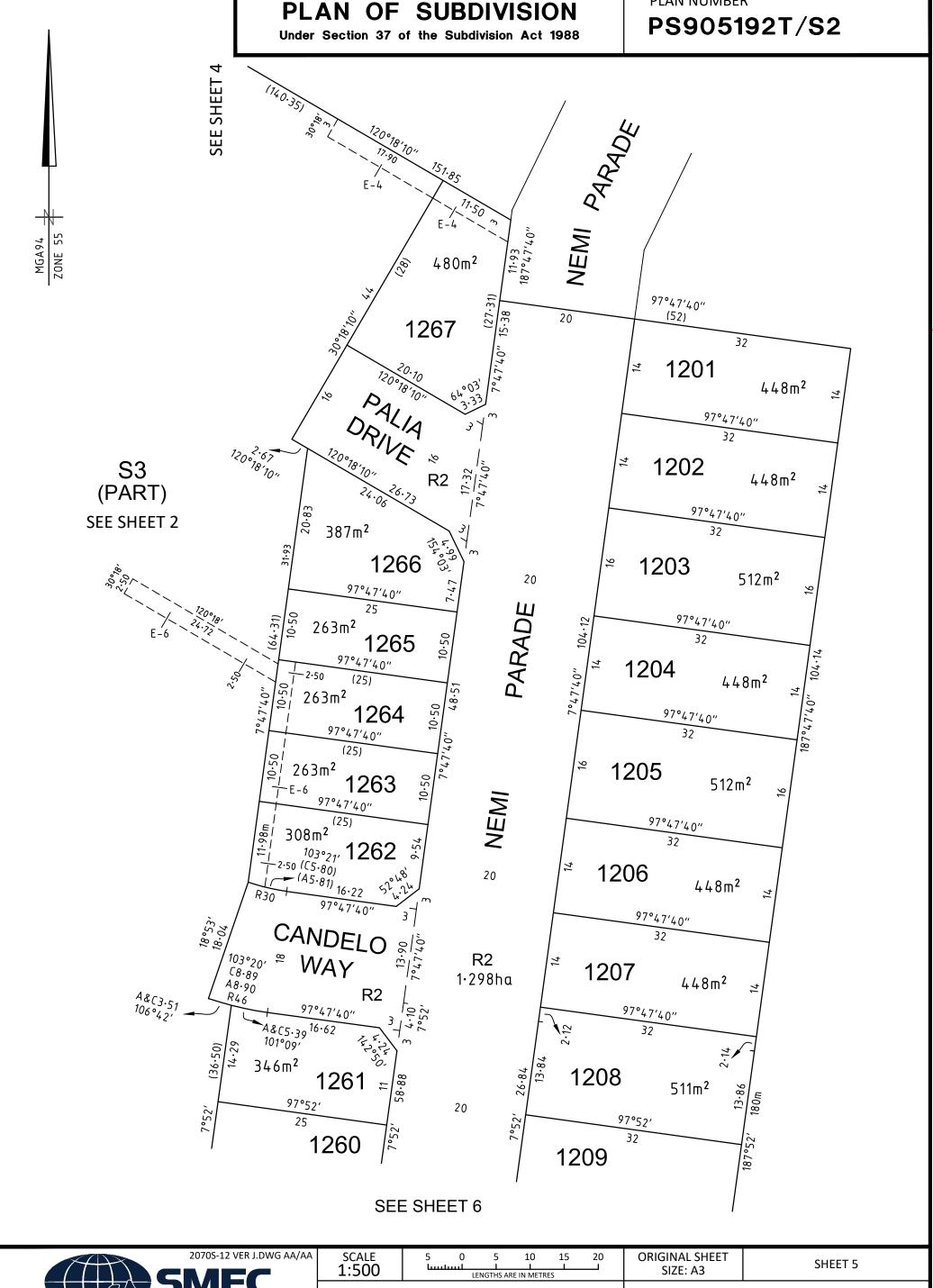
LENGTHS ARE IN METRES

ORIGINAL SHEET SIZE: A3

SHEET 4

Digitally signed by: Adrian Thomas, Licensed Surveyor, Surveyor's Plan Version (J), 15/05/2024, SPEAR Ref: S193079M

Digitally signed by: Wyndham City Council, 24/05/2024, SPEAR Ref: S193079M



Digitally signed by: Adrian Thomas, Licensed Surveyor,

Surveyor's Plan Version (J),

15/05/2024, SPEAR Ref: S193079M

Member of the Surbana Jurong Group

REF 2070s-12

Digitally signed by: Wyndham City Council,

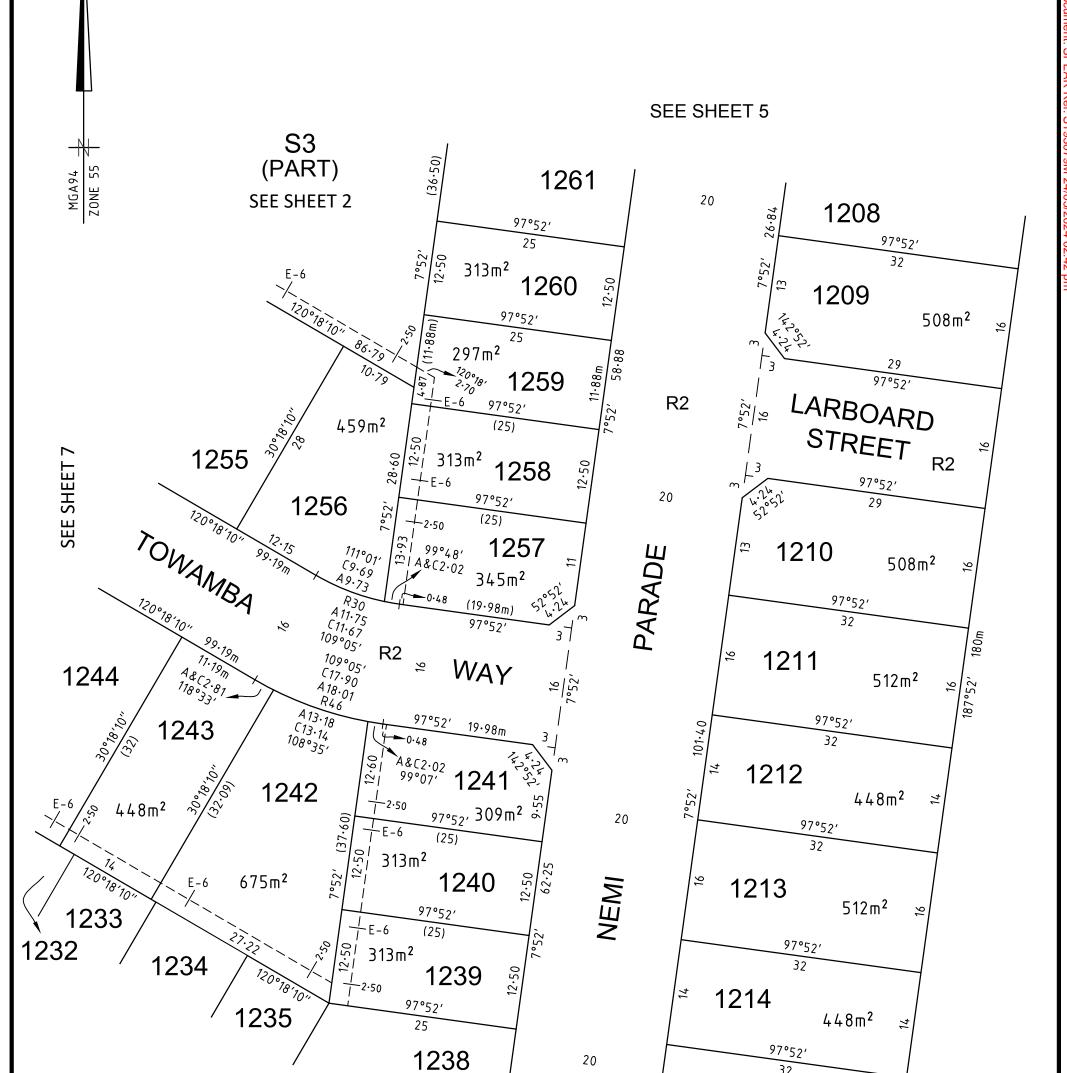
SPEAR Ref: S193079M

24/05/2024,

PLAN NUMBER

Under Section 37 of the Subdivision Act 1988

PLAN NUMBER
PS905192T/S2



SEE SHEET 9



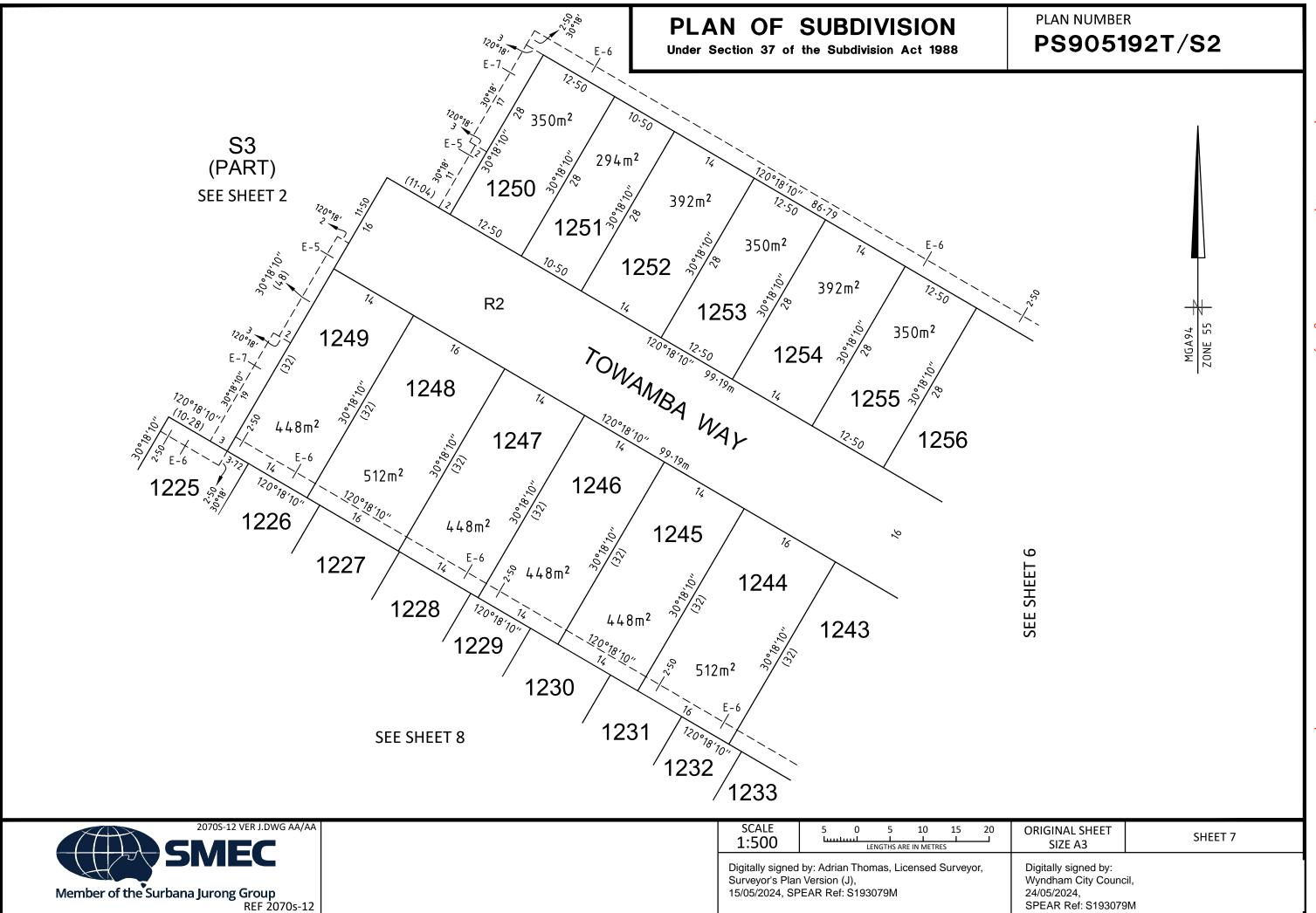
| SCALE | |
|-------|--|
| 1:500 | |

5 0 5 10 15 20 LILLI I I J LENGTHS ARE IN METRES ORIGINAL SHEET SIZE: A3

1215

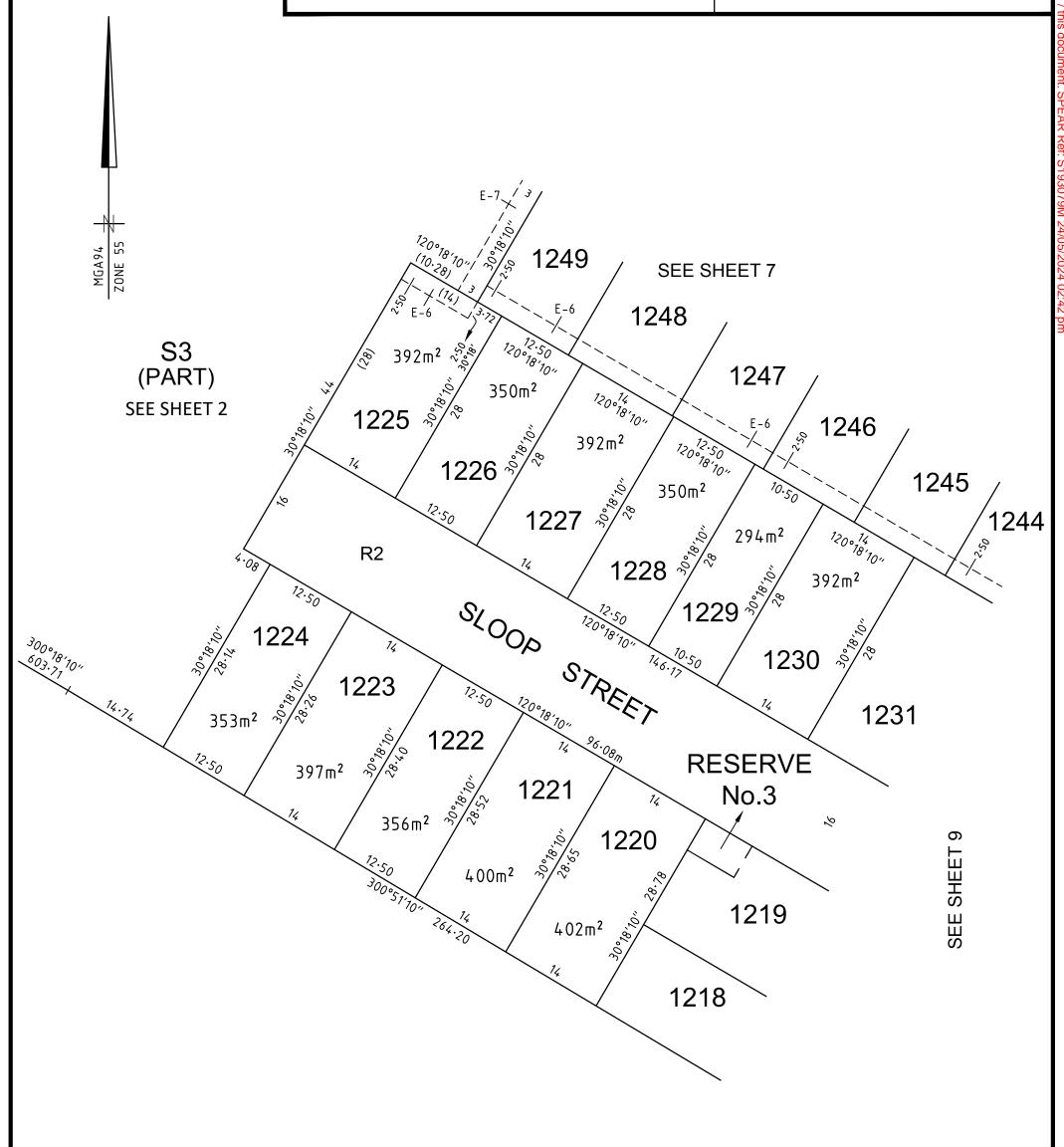
SHEET 6

Digitally signed by: Adrian Thomas, Licensed Surveyor, Surveyor's Plan Version (J), 15/05/2024, SPEAR Ref: S193079M Digitally signed by: Wyndham City Council, 24/05/2024, SPEAR Ref: S193079M



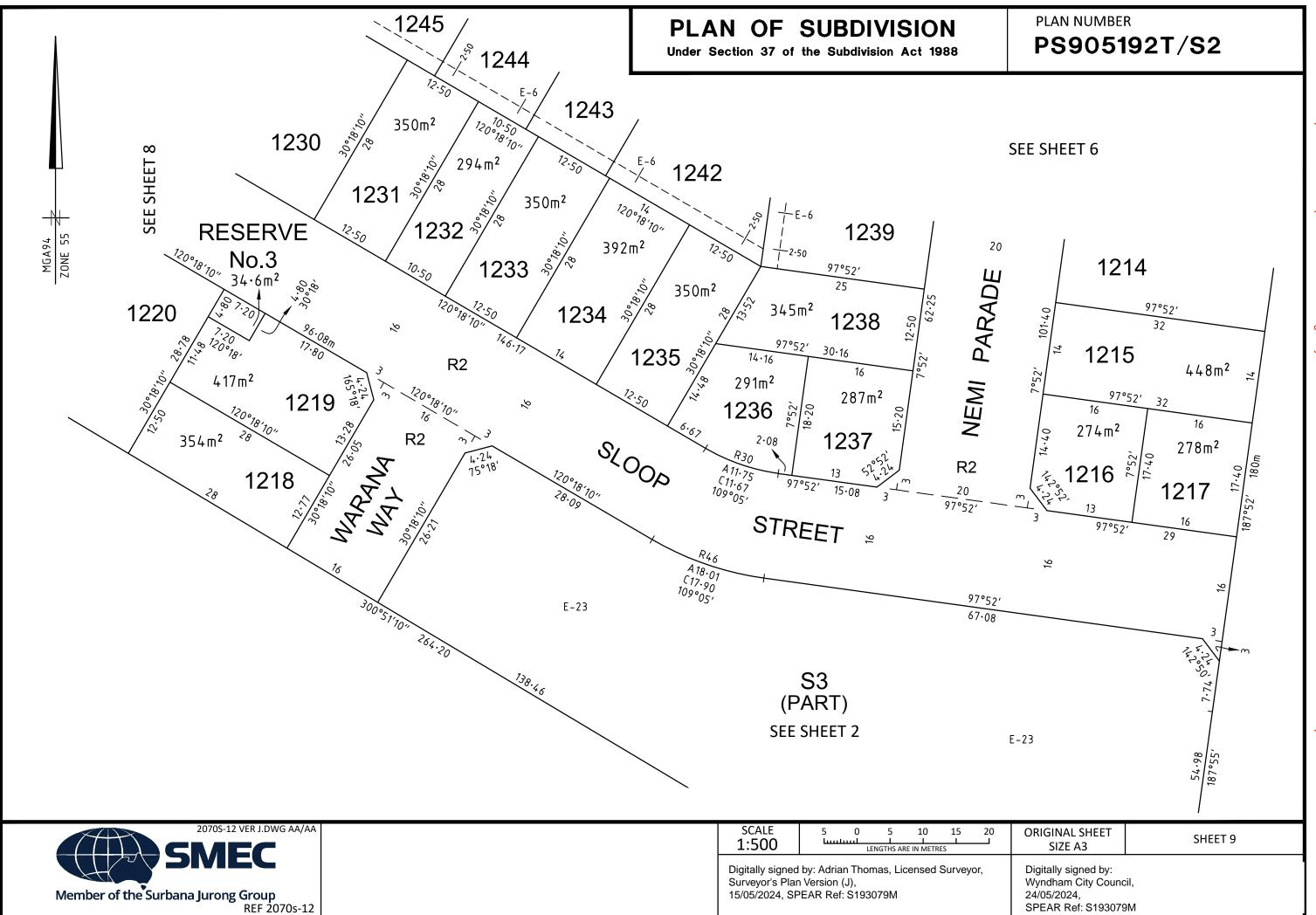
Under Section 37 of the Subdivision Act 1988

PLAN NUMBER **PS905192T/S2**





| SCALE | |
|-------|--|
| 1:500 | |



Under Section 37 of the Subdivision Act 1988

PLAN NUMBER **PS905192T/S2**

Upon registration of this plan the following restrictions are created:

The registered proprietors of the burdened land covenant with the registered proprietors of the benefited land as set out in the restriction with the intent that the burden of the restriction runs with and binds the burdened land and the benefit of the restriction is annexed to and runs with the benefited land.

CREATION OF RESTRICTION A

Table of Land Burdened and Land Benefited:

| BURDENED LOT No. | BENEFITING LOTS |
|------------------|--|
| 1201 | 1202 |
| 1202 | 1201, 1203 |
| 1203 | 1202, 1204 |
| 1204 | 1203, 1205 |
| 1205 | 1204, 1206 |
| 1206 | 1205, 1207 |
| 1207 | 1206, 1208 |
| 1208 | 1207, 1209 |
| 1209 | 1208 |
| 1210 | 1211 |
| 1211 | 1210, 1212 |
| 1212 | 1211, 1213 |
| 1213 | 1212, 1214 |
| 1214 | 1213, 1215 |
| 1215 | 1214, 1216, 1217 |
| 1216 | 1215, 1217 |
| 1217 | 1215, 1216 |
| 1218 | 1219, 1220 |
| 1219 | 1218, 1220 |
| 1220 | 1218, 1219, 1221 |
| 1221 | 1220, 1222 |
| 1222 | 1220, 1222 1221, 1223 1222, 1224 |
| 1223 | 1222, 1224 |
| 1224 | 1223 |
| 1225 | 1226, 1249 |
| 1226 | 1225, 1227, 1248, 1249 |
| 1227 | 1226, 1228, 1247, 1248 |
| 1228 | 1227, 1229, 1247 |
| 1229 | 1228, 1230, 1246, 1247 |
| 1230 | 1229, 1231, 1245, 1246 |
| 1231 | 1230, 1232, 1244, 1245 |
| 1232 | 1231, 1233, 1243, 1244 |
| 1233 | 1232, 1234, 1242, 1243 |
| 1234 | 1233, 1235, 1242 |

| DUDDENED LOT No | DENEELTING LOTS | | | | | |
|------------------|---|--|--|--|--|--|
| BURDENED LOT No. | BENEFITING LOTS | | | | | |
| 1235 | 1234, 1236, 1238, 1242 | | | | | |
| 1236 | 1235, 1237, 1238 | | | | | |
| 1237 | 1236, 1238 | | | | | |
| 1238 | 1235, 1236, 1237, 1239 | | | | | |
| 1239 | 1238, 1240, 1242 | | | | | |
| 1240 | 1239, 1241, 1242 | | | | | |
| 1241 | 1240, 1242 | | | | | |
| 1242 | 1233, 1234, 1235, 1239, 1240, 1241, 1243 | | | | | |
| 1243 | 1232, 1233, 1242, 1244 | | | | | |
| 1244 | 1231, 1232, 1243, 1245 | | | | | |
| 1245 | 1230, 1231, 1244, 1246 | | | | | |
| 1246 | 1229, 1230, 1245, 1247 | | | | | |
| 1247 | 1227, 1228, 1229, 1246, 1248 | | | | | |
| 1248 | 1226, 1227, 1247, 1249 | | | | | |
| 1249 | 1225, 1226, 1248 | | | | | |
| 1250 | 1251 | | | | | |
| 1251 | 1250, 1252 | | | | | |
| 1252 | 1251, 1253 | | | | | |
| 1253 | 1252, 1254 | | | | | |
| 1254 | 1253, 1255 | | | | | |
| 1255 | 1254, 1256 | | | | | |
| 1256 | 1255, 1257, 1258, 1259 | | | | | |
| 1257 | 1256, 1258 | | | | | |
| 1258 | 1256, 1257, 1259 | | | | | |
| 1259 | 1256, 1258, 1260 | | | | | |
| 1260 | 1259, 1261 | | | | | |
| 1261 | 1260 | | | | | |
| 1262 | 1263 | | | | | |
| 1263 | 1262, 1264 | | | | | |
| 1264 | 1263, 1265 | | | | | |
| 1265 | 1264, 1266 | | | | | |
| 1266 | 1265 | | | | | |
| 1267 | 1266 | | | | | |

DESCRIPTION OF RESTRICTION

The registered proprietor or proprietors for the time being of any burdened lot on the Plan of Subdivision must not without the consent of the Responsible Authority build or allow to be built on the lot:

Memorandum of Common Provisions (MCP)

1. Any building other than a building which has been constructed and sited in accordance with the Memorandum of Common Provisions registered in Dealing No. AA10070 and which Memorandum of Common Provisions is incorporated in this plan.

Small Lot Housing Code

2. Any building in the case of lots less than 300 square metres unless in accordance with the Small Lot Housing Code or unless a specific Planning Permit for the building has been obtained from Wyndham City Council.

The restrictions in paragraphs 1 and 2 shall cease to burden any lot on the Plan of Subdivision with affect from 31st December 2033.



ORIGINAL SHEET SIZE: A3

SHEET 10

OWNERS CORPORATION SCHEDULE

PS905192T/S2

Owners Corporation No. 1 Plan No. PS905192T

ALL THE LOTS IN THE TABLE BELOW Land affected by Owners Corporation:

Common Property No.: 1

Limitations of Owners Corporation: Unlimited

Notations

NIL

| Totals | | | | | | |
|------------------------|-------------|-----------|--|--|--|--|
| | Entitlement | Liability | | | | |
| This schedule | 6701 | 6701 | | | | |
| Balance of existing OC | 5700 | 5700 | | | | |
| Overall Total | 12401 | 12401 | | | | |

| Lot Entitlement and Lot Liability | | | | | | | | | | | |
|-----------------------------------|-------------|-----------|------|-------------|-----------|-----|-------------|-----------|-----|-------------|-----------|
| Lot | Entitlement | Liability | Lot | Entitlement | Liability | Lot | Entitlement | Liability | Lot | Entitlement | Liability |
| 1201 | 100 | 100 | 1250 | 100 | 100 | | | | | | |
| 1202 | 100 | 100 | 1251 | 100 | 100 | | | | | | |
| 1203 | 100 | 100 | 1252 | 100 | 100 | | | | | | |
| 1204 | 100 | 100 | 1253 | 100 | 100 | | | | | | |
| 1205 | 100 | 100 | 1254 | 100 | 100 | | | | | | |
| 1206 | 100 | 100 | 1255 | 100 | 100 | | | | | | |
| 1207 | 100 | 100 | 1256 | 100 | 100 | | | | | | |
| 1208 | 100 | 100 | 1257 | 100 | 100 | | | | | | |
| 1209 | 100 | 100 | 1258 | 100 | 100 | | | | | | |
| 1210 | 100 | 100 | 1259 | 100 | 100 | | | | | | |
| 1211 | 100 | 100 | 1260 | 100 | 100 | | | | | | |
| 1212 | 100 | 100 | 1261 | 100 | 100 | | | | | | |
| 1213 | 100 | 100 | 1262 | 100 | 100 | | | | | | |
| 1214 | 100 | 100 | 1263 | 100 | 100 | | | | | | |
| 1215 | 100 | 100 | 1264 | 100 | 100 | | | | | | |
| 1216 | 100 | 100 | 1265 | 100 | 100 | | | | | | |
| 1217 | 100 | 100 | 1266 | 100 | 100 | | | | | | |
| 1218 | 100 | 100 | 1267 | 100 | 100 | | | | | | |
| 1219 | 100 | 100 | S3 | 1 | 1 | | | | | | |
| 1220 | 100 | 100 | | | | | | | | | |
| 1221 | 100 | 100 | | | | | | | | | |
| 1222 | 100 | 100 | | | | | | | | | |
| 1223 | 100 | 100 | | | | | | | | | |
| 1224 | 100 | 100 | | | | | | | | | |
| 1225 | 100 | 100 | | | | | | | | | |
| 1226 | 100 | 100 | | | | | | | | | |
| 1227 | 100 | 100 | | | | | | | | | |
| 1228 | 100 | 100 | | | | | | | | | |
| 1229 | 100 | 100 | | | | | | | | | |
| 1230 | 100 | 100 | | | | | | | | | |
| 1231 | 100 | 100 | | | | | | | | | |
| 1232 | 100 | 100 | | | | | | | | | |
| 1233 | 100 | 100 | | | | | | | | | |
| 1234 | 100 | 100 | | | | | | | | | |
| 1235 | 100 | 100 | | | | | | | | | |
| 1236 | 100 | 100 | | | | | | | | | |
| 1237 | 100 | 100 | | | | | | | | | |
| 1238 | 100 | 100 | | | | | | | | | |
| 1239 | 100 | 100 | | | | | | | | | |
| 1240 | 100 | 100 | | | | | | | | | |
| 1241 | 100 | 100 | | | | | | | | | |
| 1242 | 100 | 100 | | | | | | | | | |
| 1243 | 100 | 100 | | | | | | | | | |
| 1244 | 100 | 100 | | | | | | | | | |
| 1245 | 100 | 100 | | | | | | | | | |
| 1246 | 100 | 100 | | | | | | | | | |
| 1247 | 100 | 100 | | | | | | | | | |
| 1248 | 100 | 100 | | | | | | | | | |
| 1249 | 100 | 100 | | | | | | | | | |
| | | | | | | | | | | | |



SURVEYORS FILE REFERENCE:

2070s-12

SHEET 1

Digitally signed by: Adrian Thomas, Licensed Surveyor, Surveyor's Plan Version (J), 15/05/2024, SPEAR Ref: S193079M

Wyndham City Council, 24/05/2024,

ORIGINAL SHEET SIZE: A3 Digitally signed by: SPEAR Ref: S193079M