

## RATHDOWNE ESTATE

450 CRAIGIEBURN ROAD, WOLLERT, VICTORIA

# STAGE 31

LANDSCAPE CONTRACT: RAT-31-SS

LANDSCAPE WORKS

CLIENT: VILLAWOOD

ISSUE FOR: **COUNCIL APPROVAL** 

DATE: AUGUST 2024

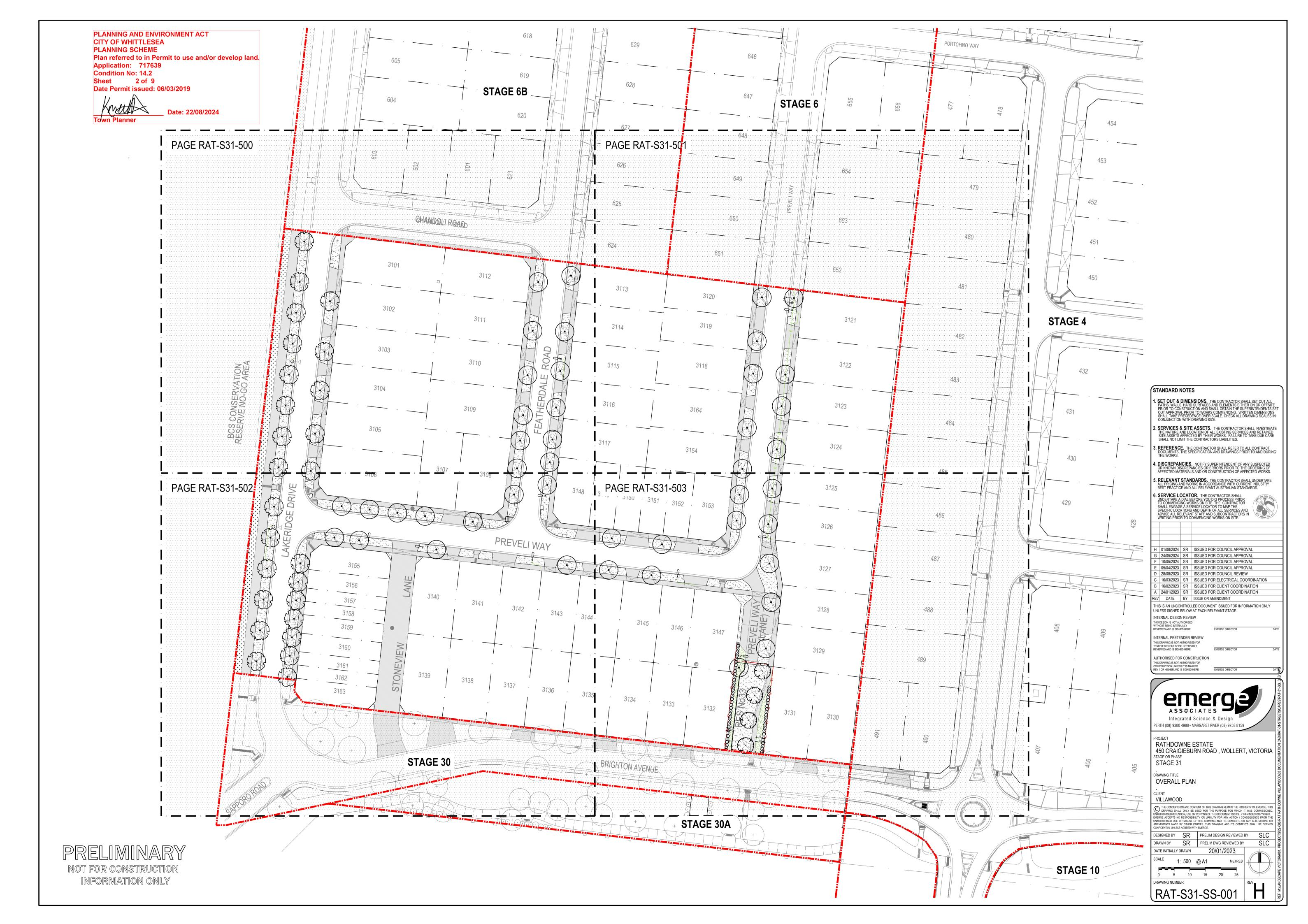
Sheet List Table			
SHEET	REVISION	SHEET TITLE	
RAT-S31-SS-000	н	COVER	
RAT-S31-SS-001	Н	OVERALL PLAN	
RAT-S31-SS-500	Н	PLANTING PLAN 1	
RAT-S31-SS-501	Н	PLANTING PLAN 2	
RAT-S31-SS-502	Н	PLANTING PLAN 3	
RAT-S31-SS-503	Н	PLANTING PLAN 4	
RAT-S31-SS-920	Н	FENCES AND GATES DETAILS	
RAT-S31-SS-970	Н	SOFTWORKS DETAILS	
RAT-S31-SS-971	Н	STREET TREE SECTION	

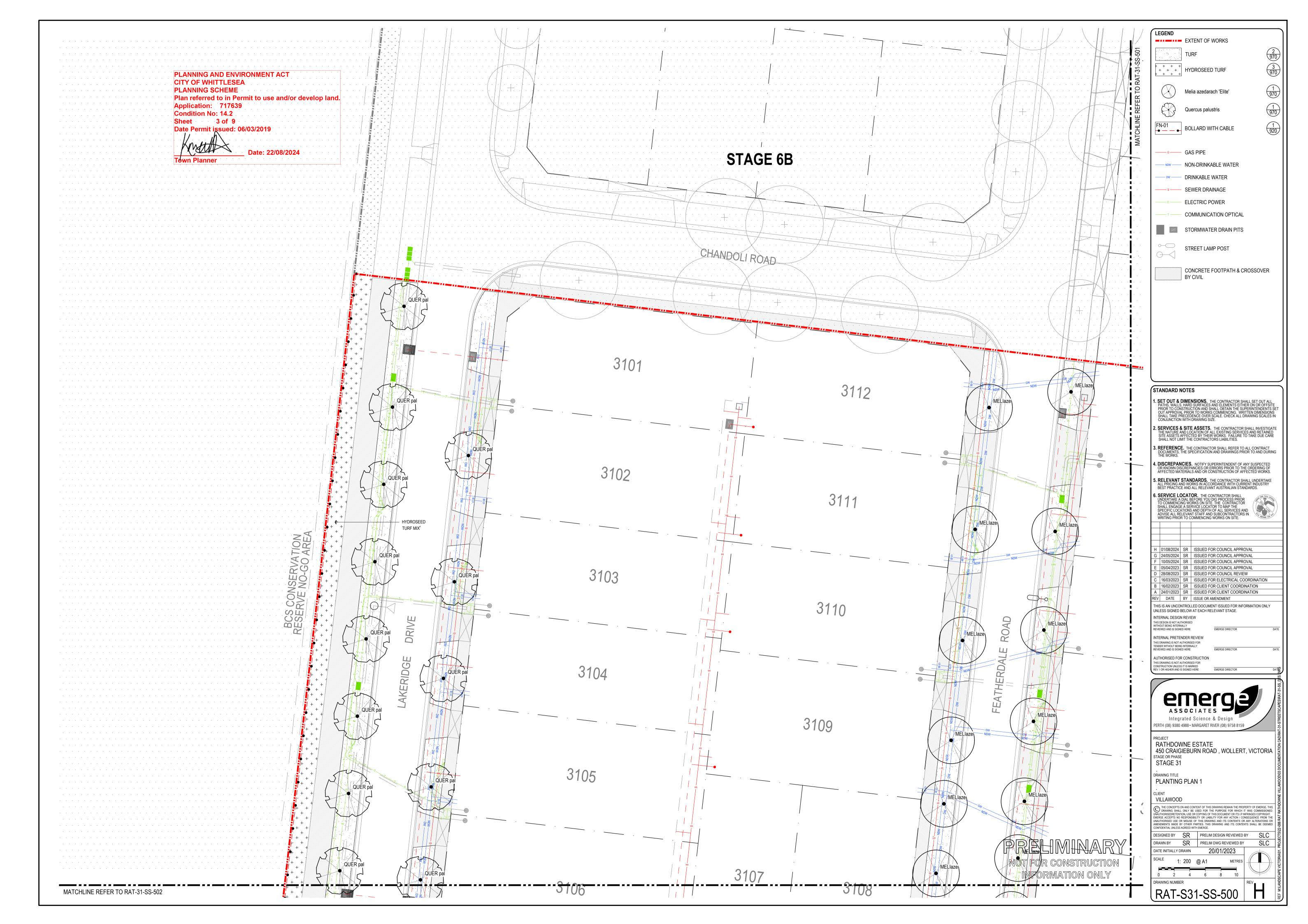
STREET TREE LAYOUT PREPARED BASED ON:				
REFERANCE DRAWING	DATE	VERSION		
CIVIL: 9365-31-E-R&D.dwg Breese Pitt Dixon Pty. Ltd. (BPD) 1 Cato Street Harthorn East, VIC 3123 03 8823 2300	Aug 2023	Α		
ELECTRICAL: VE5-0351066-001.dwg Plan B - Services Building 20, 270 Ferntree Gully Rd. Nothing Hill, VIC 3168 (03) 9501 2055	Mar 2024	1.0		
TELECOMMUNITATION: RATH-0031.Rev1.dwg OPTICOMM	FEB 2024	1.0		

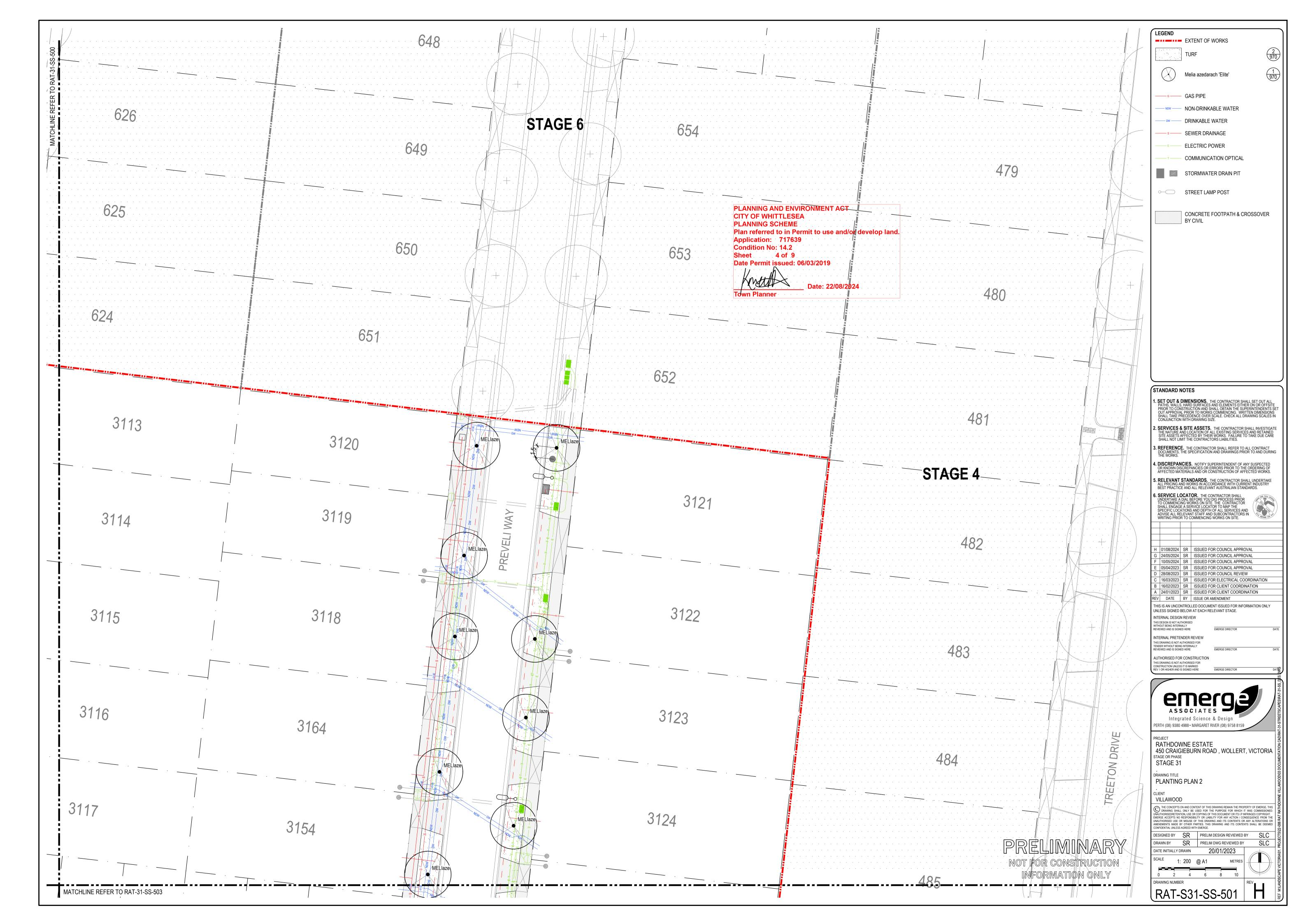


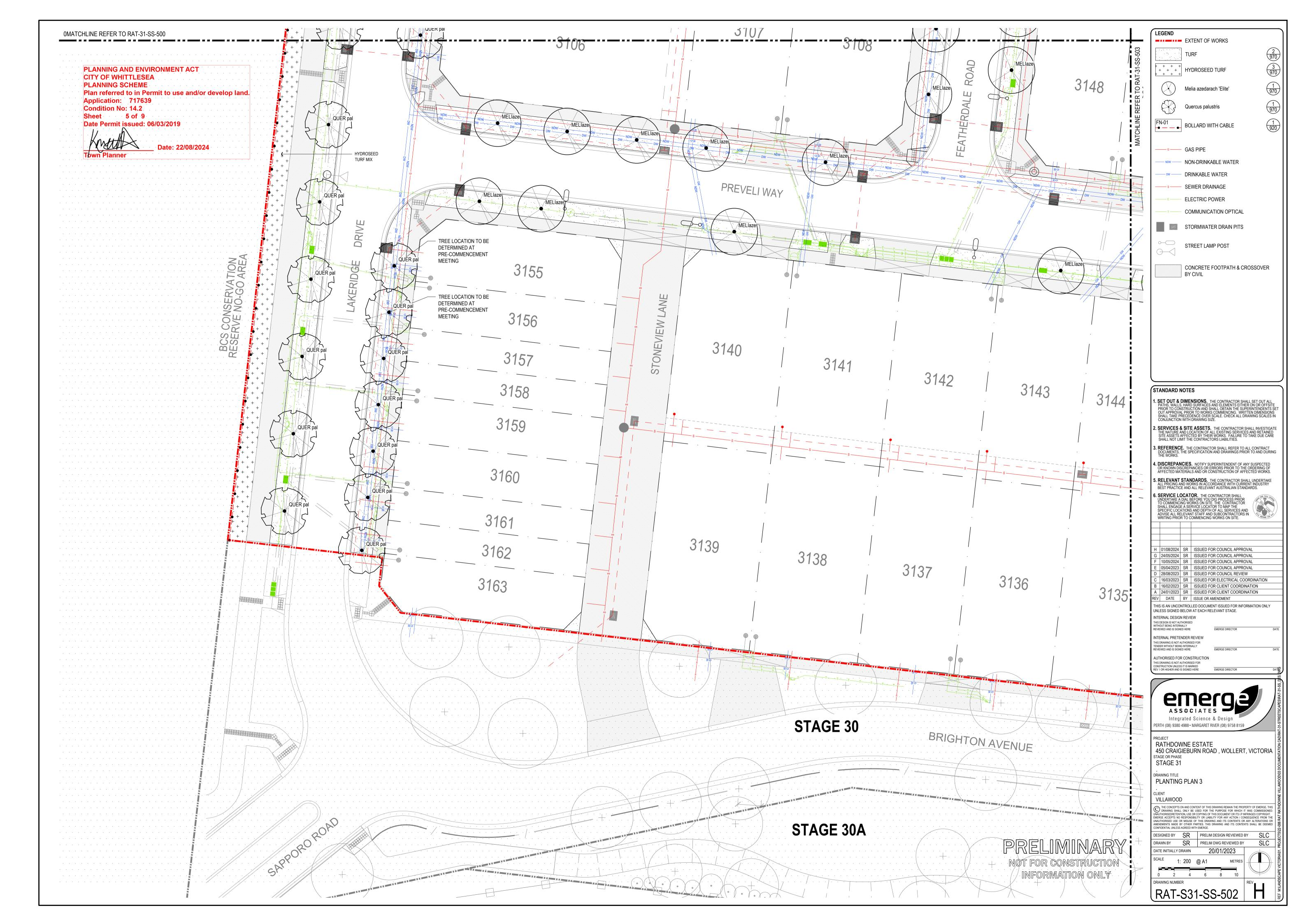
INFORMATION ONLY

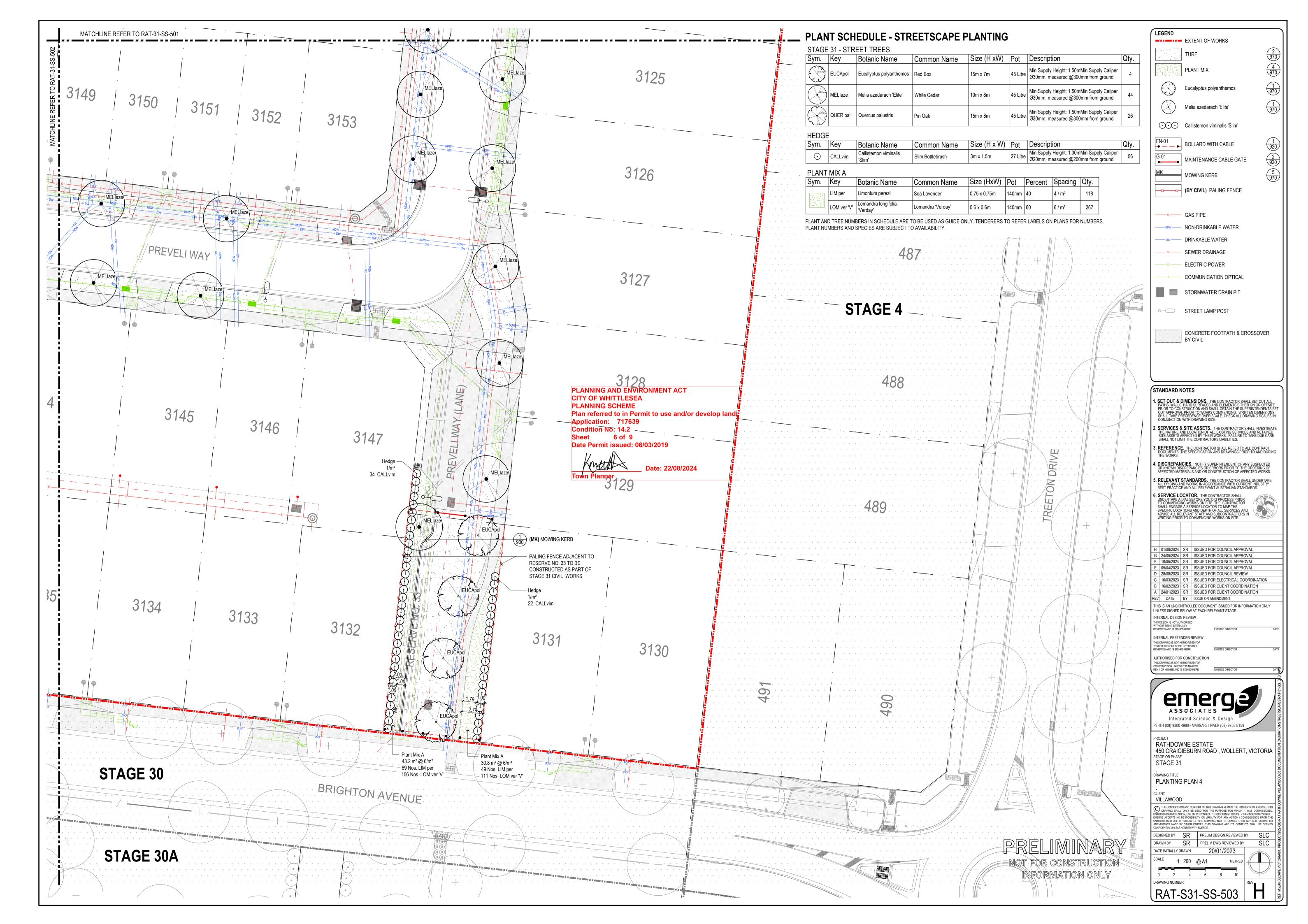


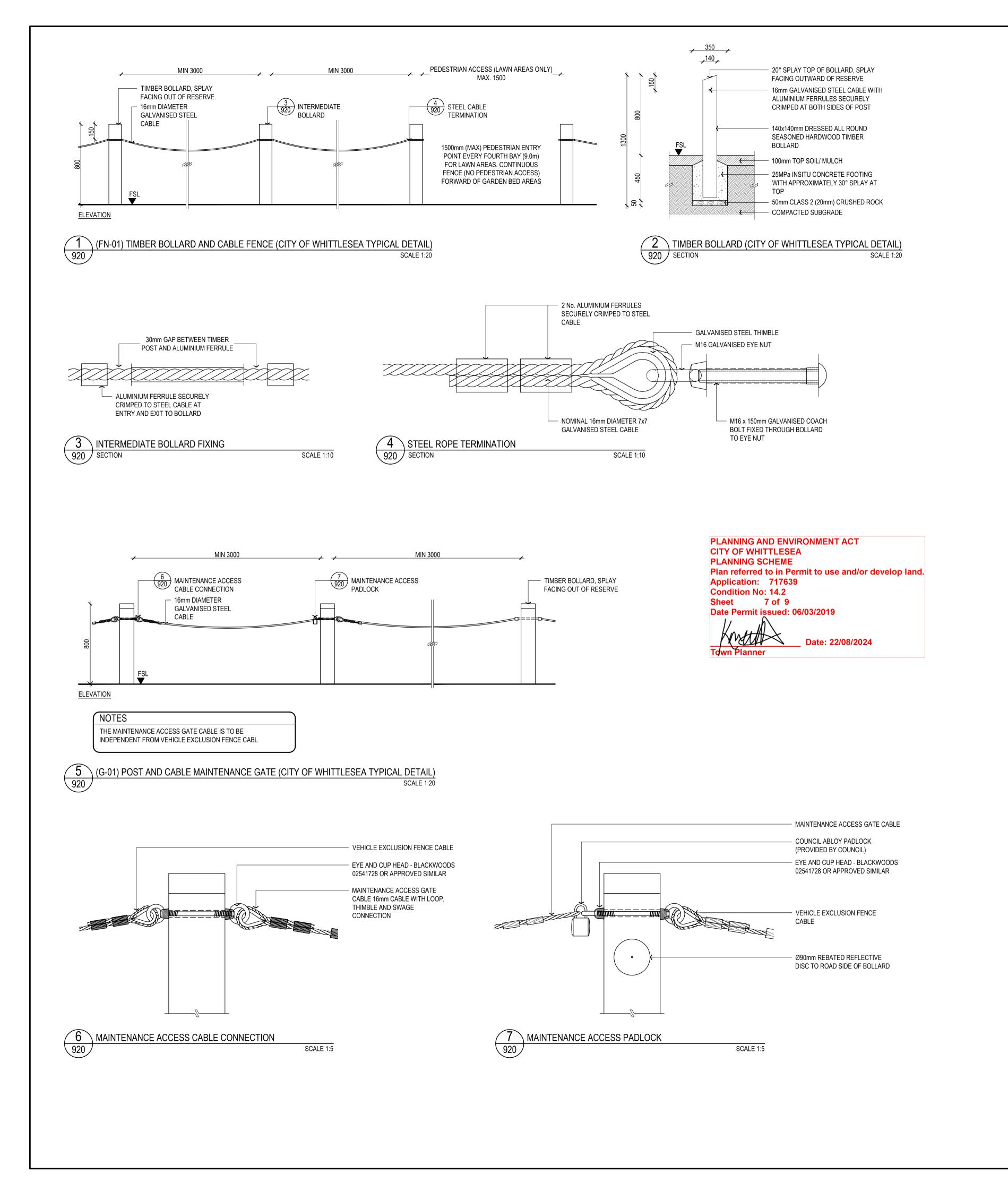












# NOT FOR CONSTRUCTION

INFORMATION ONLY

### STANDARD NOTES 1. SET OUT & DIMENSIONS. THE CONTRACTOR SHALL SET OUT ALL PATHS, WALLS, HARD SURFACES AND ELEMENTS EITHER ON OR OFFSITE PRIOR TO CONSTRUCTION AND SHALL OBTAIN THE SUPERINTENDENTS SET OUT APPROVAL PRIOR TO WORKS COMMENCING. WRITTEN DIMENSIONS SHALL TAKE PRECEDENCE OVER SCALE. CHECK ALL DRAWING SCALES IN CONJUNCTION WITH DRAWING SIZE. 2. SERVICES & SITE ASSETS. THE CONTRACTOR SHALL INVESTIGATE THE NATURE AND LOCATION OF ALL EXISTING SERVICES AND RETAINED SITE ASSETS AFFECTED BY THEIR WORKS. FAILURE TO TAKE DUE CARE SHALL NOT LIMIT THE CONTRACTORS LIABILITIES.

3. REFERENCE. THE CONTRACTOR SHALL REFER TO ALL CONTRACT DOCUMENTS, THE SPECIFICATION AND DRAWINGS PRIOR TO AND DURING THE WORKS.

4. DISCREPANCIES. NOTIFY SUPERINTENDENT OF ANY SUSPECTED OR KNOWN DISCREPANCIES OR ERRORS PRIOR TO THE ORDERING OF AFFECTED MATERIALS AND OR CONSTRUCTION OF AFFECTED WORKS. RELEVANT STANDARDS. THE CONTRACTOR SHALL UNDERTAKE ALL PRICING AND WORKS IN ACCORDANCE WITH CURRENT INDUSTRY BEST PRACTICE AND ALL RELEVANT AUSTRALIAN STANDARDS.

6. SERVICE LOCATOR. THE CONTRACTOR SHALL UNDERTAKE A DIAL BEFORE YOU DIG PROCESS PRIOR TO COMMENCING WORKS ON SITE. THE CONTRACTOR SHALL ENGAGE A SERVICE LOCATOR TO MAP THE SPECIFIC LOCATIONS AND DEPTH OF ALL SERVICES AND ADVISE ALL RELEVANT STAFF AND SUBCONTRACTORS IN WRITING PRIOR TO COMMENCING WORKS ON SITE.

01/08/2024 SR ISSUED FOR COUNCIL APPROVAL 24/05/2024 SR ISSUED FOR COUNCIL APPROVAL

10/05/2024 SR ISSUED FOR COUNCIL APPROVAL D 28/08/2023 SR ISSUED FOR COUNCIL REVIEW 16/03/2023 SR ISSUED FOR ELECTRICAL COORDINATION 16/02/2023 SR ISSUED FOR CLIENT COORDINATION A 24/01/2023 SR ISSUED FOR CLIENT COORDINATION REV DATE BY ISSUE OR AMENDMENT

THIS IS AN UNCONTROLLED DOCUMENT ISSUED FOR INFORMATION ONLY UNLESS SIGNED BELOW AT EACH RELEVANT STAGE. INTERNAL DESIGN REVIEW

THIS DESIGN IS NOT AUTHORISED WITHOUT BEING INTERNALLY REVIEWED AND IS SIGNED HERE

INTERNAL PRETENDER REVIEW THIS DRAWING IS NOT AUTHORISED FOR TENDER WITHOUT BEING INTERNALLY REVIEWED AND IS SIGNED HERE

AUTHORISED FOR CONSTRUCTION THIS DRAWING IS NOT AUTHORISED FOR CONSTRUCTION UNLESS IT IS MARKED REV 1 OR HIGHER AND IS SIGNED HERE EMERGE DIRECTOR



EMERGE DIRECTOR

RATHDOWNE ESTATE 450 CRAIGIEBURN ROAD, WOLLERT, VICTORIA STAGE OR PHASE STAGE 31

FENCES AND GATES DETAILS

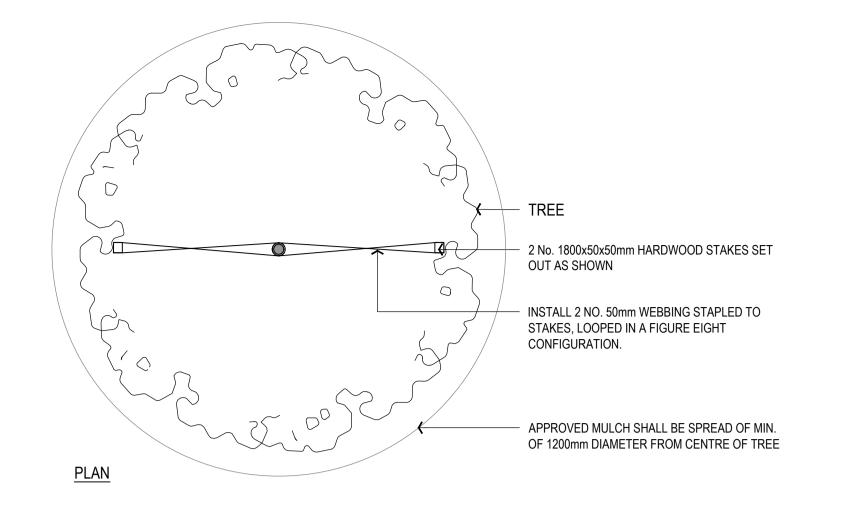
#### VILLAWOOD

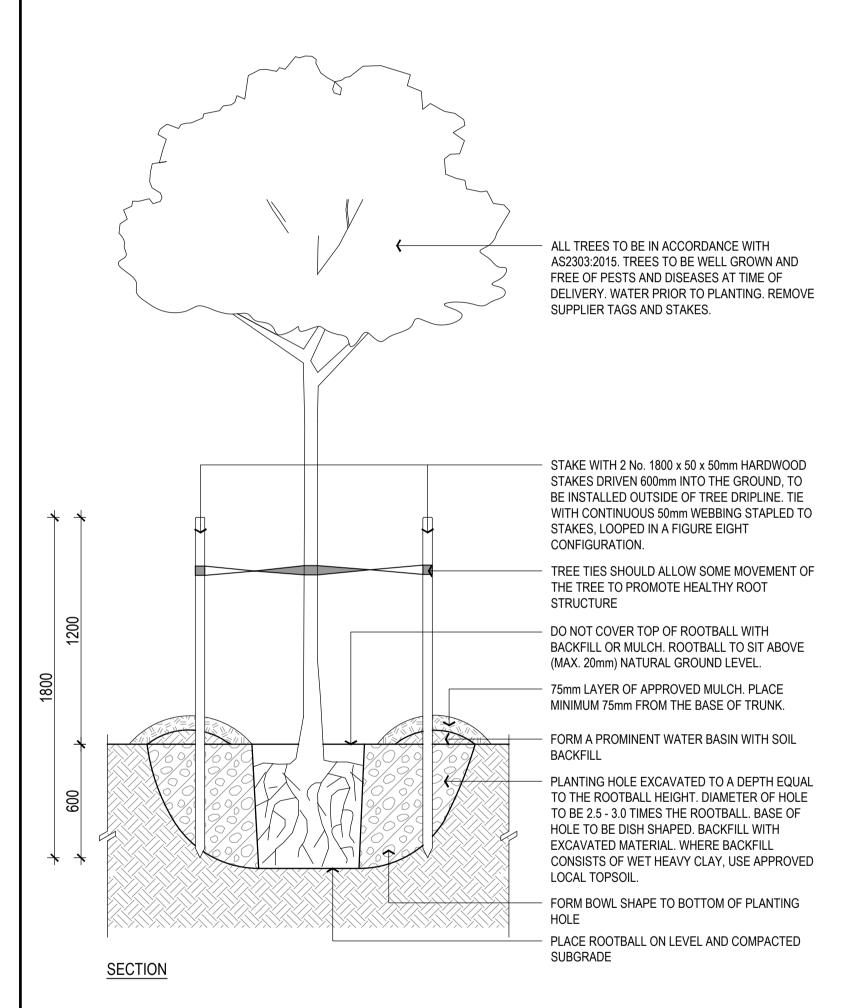
THE CONCEPTS ON AND CONTENT OF THIS DRAWING REMAIN THE PROPERTY OF EMERGE. THIS DRAWING SHALL ONLY BE USED FOR THE PURPOSE FOR WHICH IT WAS COMMISSIONED. UNAUTHORISEDRETENTION, USE OR COPYING OF THIS DOCUMENT OR ITS IP INFRINGES COPYRIGHT. EMERGE ACCEPTS NO RESPONSIBILITY OR LIABILITY FOR ANY ACTION / CONSEQUENCE FROM THE UNAUTHORISED USE OR MISUSE OF THIS DRAWING AND ITS CONTENTS OR ANY ALTERATIONS OR AMENDMENTS MADE BY OTHER PARTIES. THIS DRAWING AND ITS CONTENTS SHALL BE DEEMED CONFIDENTIAL UNLESS AGREED WITH EMERGE.

DESIGNED BY SR PRELIM DESIGN REVIEWED BY SLC DRAWN BY SR PRELIM DWG REVIEWED BY 20/01/2023 DATE INITIALLY DRAWN

AS SHOWN

RAT-S31-SS-920





NOTES

1. IT IS THE RESPONSIBILITY OF THE CONTRACTOR TO CONFIRM THE LOCATION OF ALL UNDERGROUND SERVICES PRIOR TO COMMENCEMENT OF ANY EXCAVATION WORKS, TREE PLANTING, SPECIFICATIONS, STREET TREE OFFSETS / CLEARANCE, HOLD POINTS, SPECIES SUBSTITUTION, TREE STAKING AND TREE MAINTENANCE TO BE UNDERTAKEN IN ACCORDANCE WITH CITY OF WHITTLESEA MINIMUM LANDSCAPE MAINTENANCE SPECIFICATION OF SERVICES AND WORKS MAY 2010.

- 2. TREE WATERING (1): IMMEDIATELY AFTER PLANTING, TREE SHALL BE WATERED THOROUGHLY REGARDLESS OF WEATHER CONDITIONS, QUANTITY OF WATER WILL BE ADEQUATE TO SATURATE THE ROOT BALL TO ITS CORE
- 3. TREE WATERING (2): POST PLANTING, PROVIDE A MINIMUM OF 15 LITRES OF WATER (FOR TREE IN 45 LITRE POT) TO THE NEWLY PLANTED TREE PER 7 DAYS. WATER AT A SLOW RATE SO AS NOT TO DISPLACE MULCH. FOR TREES IN POT SIZE LARGER THAN 45 LITRES, PROVIDE QUANTITY OF WATER ONE THIRD OF THAT POT SIZE.

SCALE 1:20

1 45 LITRE ADVANCED TREE PLANTING
970 PLAN, SECTION

200mm CULTIVATED SITE TOPSOIL AS PER SPECIFICATION

SUB-GRADE

ROLL-ON TURF AREAS
970 SECTION SCALE 1:10

SEED MIX

50% Themada trianda
35% Rytidosperma caespitosum
15% Rytidosperma racemosum
ALL SEED TO BE NATIVE PROVENANCE

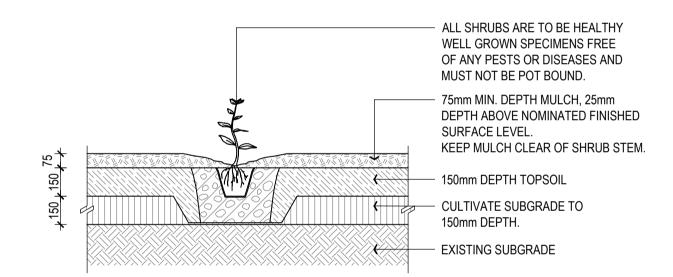
HYDROSEED WITH SEED MIX AS NOTED
ABOVE

100mm TOPSOIL AS PER SPECIFICATION
200mm MACHINE CULTIVATEDSITE SOIL
SUB-GRADE

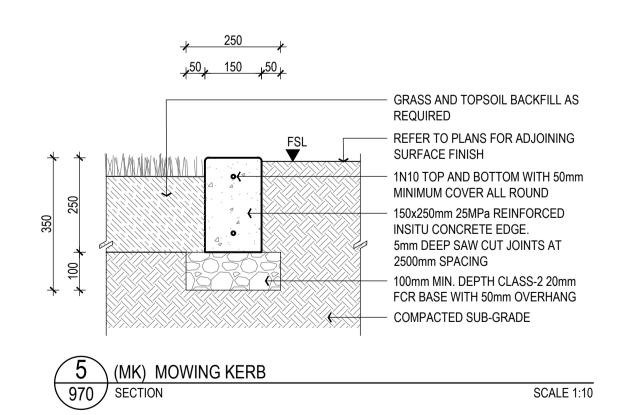
NOTES

- Existing pasture grass and/or weeds are to be sprayed with herbicide.
- No machinery to be used within the drip line of existing trees.
   Topsoil to be raked to a fine tilth, removal of all surface rocks, large lumps of clay, weeds and rubbish prior to
- application of seed to all areas as shown.4. New grassed areas to be protected from trespass and traffic with star pickets and barrier rope until grass is established.

3 HYDROSEED TURF AREAS
970 SECTION SCALE 1:10

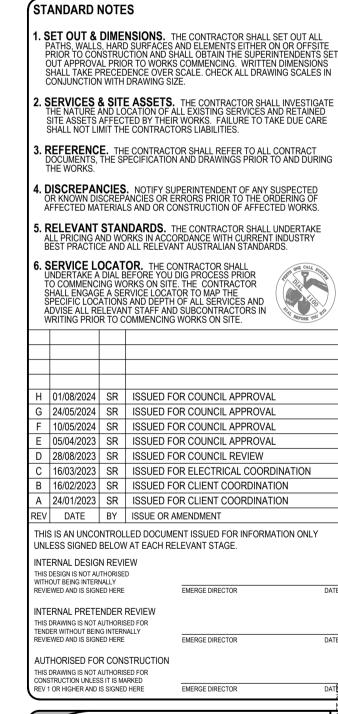


4 140mm - 200mm POT PLANTING SCALE 1:20



PLANNING AND ENVIRONMENT ACT
CITY OF WHITTLESEA
PLANNING SCHEME
Plan referred to in Permit to use and/or develop land.
Application: 717639
Condition No: 14.2
Sheet 8 of 9
Date Permit issued: 06/03/2019

Date: 22/08/2024
Town Planner



PRELIMINARY

NOT FOR CONSTRUCTION

INFORMATION ONLY

PROJECT
RATHDOWNE ESTATE
450 CRAIGIEBURN ROAD, WOLLERT, VICTORIA
STAGE OR PHASE
STAGE 31
.
DRAWING TITLE
SOFTWORKS DETAILS
.
CLIENT
VILLAWOOD

THE CONCEPTS ON AND CONTENT OF THIS DRAWING REMAIN THE PROPERTY OF EMERGE. THIS
DRAWING SHALL ONLY BE USED FOR THE PURPOSE FOR WHICH IT WAS COMMISSIONED.
UNAUTHORISEDRETENTION, USE OR COPYING OF THIS DOCUMENT OR ITS. IP INFRINGES COPYRIGHT.
EMERGE ACCEPTS NO RESPONSIBILITY OR LABILITY FOR ANY ACTION / CONSEQUENCE FROM THE
UNAUTHORISED USE OR MISUSE OF THIS DRAWING AND ITS CONTENTS OR ANY ALTERATIONS OR
AMENDMENTS MADE BY OTHER PARTIES. THIS DRAWING AND ITS CONTENTS SHALL BE DEEMED
CONFIDENTIAL UNLESS AGREED WITH EMERGE.

DESIGNED BY SR PRELIM DESIGN REVIEWED BY SLC

DATE INITIALLY DRAWN
20/01/2023

SCALE

AS SHOWN

RAT-S31-SS-970

Integrated Science & Design

PERTH (08) 9380 4988 • MARGARET RIVER (08) 9758 8159

