PLAN OF SUBDIVISION

Under Section 37 of the Subdivision Act 1988

PLAN NUMBER

PS841640V/S3

CREATION OF RESTRICTION A

The following Restriction is to be created upon registration of Plan of Subdivision PS841640V/S3 by way of a restrictive covenant and as a restriction as defined in the Subdivision Act 1988.

Table of Land Burdened and Land Benefited:

BURDENED LOT No.	BENEFITING LOTS		
301	302, 303		
302	301, 303		
303	301, 302, 304		
304	303, 305		
305	304, 306		
306	305, 307		
307	306, 308		
308	307, 309		
309	308, 310		
310	309, 311		
311	310		
312	313, 333		
313	312, 314, 332		
314	313, 315, 331, 332		
315	314, 316, 330, 331		
316	315, 317, 329		
317	316, 318, 328, 329		
318	317, 323, 327, 328		
319	320		
320	319, 321		
321	320, 322		
322	321, 334		
323	318, 324, 326		
324	323, 325		
325	324, 326		

BURDENED LOT No.	BENEFITING LOTS		
326	323, 325, 327		
327	318, 326, 328		
328	317, 318, 327, 329		
329	316, 317, 328, 330		
330	315, 329, 331		
331	314, 315, 330, 332		
332	313, 314, 331, 333		
333	312, 332		
334	322, 335		
335	334, 336		
336	335, 337		
337	336, 338		
338	337, 339, 340		
339	338, 340		
340	338, 339		
341	342		
342	341, 343		
343	342, 344		
344	343, 345		
345	344, 346		
346	345, 347		
347	346, 348		
348	347, 349		
349	348, 350		
350	349		

DESCRIPTION OF RESTRICTION

The registered proprietor or proprietors for the time being of any burdened lot on the Plan of Subdivision must not without the consent of the Responsible Authority build or allow to be built on the lot:

Memorandum of Common Provisions (MCP)

1. Any building other than a building which has been constructed and sited in accordance with the Memorandum of Common Provisions registered in Dealing No. AA and which Memorandum of Common Provisions is incorporated in this plan.

Small Lot Housing Code

2. Any building in the case of lots less than 300 square metres unless in accordance with the Small Lot Housing Code or unless a specific Planning Permit for the building has been obtained from Wyndham City Council.

The restrictions in paragraphs 1 and 2 shall cease to burden any lot on the Plan of Subdivision with affect from 1st January 2031.

APPROVED AMENDED PLAN
PLANNING AND ENVIRONMENT ACT 1987
WYNDHAM PLANNING SCHEME

Permit No: WYP10107/17.18

Sheet: 1 of 8

Approved by: Caitlin Spratling WYNDHAM CITY COUNCIL Date: 12 October 2021



SCALE	0				
	landand	1		1	
	LENG	THS ARE	IN MET	RES	

Memorandum of common provisions

Restrictive covenants in a plan Section 91A Transfer of Land Act 1958

Privacy Collection Statement

The information in this form is collected under statutory authority and is used for the purpose of maintaining publicly searchable registers and indexes.

Lodged by	
Name:	
Phone:	
Address:	
Reference:	
Customer code:	

This memorandum contains provisions which are intended for inclusion in plans under the Subdivision Act 1988 to be subsequently lodged for registration.

Operative words including words to bind the burdened land and words of annexation must not be included.

Provisions to apply to the plan:

As set out in the Plan of Subdivision PS841640V / S3 Burdened land:

Benefited land: As set out in the Plan of Subdivision PS841640V / S3

Covenants: General Definitions

> If not defined elsewhere in this document, the words below shall have the meaning attributed to them in the document identified.

In the Building Act 1993:

- Building
- Lot

In Part 5 of Building Regulations 2018:

- Height
- Setback
- Site coverage

In the Victoria Planning Provisions, 31 October 2002:

- Frontage (Clause 72)
- Dwelling (Clause 74)
- Storey (Clause 72)

35402012 SMEC Ref: 2070s-03 Alamora Ver F

- 1. The provisions are to be numbered consecutively from number 1.
- 2. Further pages may be added but each page should be consecutively numbered. APPROVED AMENDED PLAN
- 3. To be used for the inclusion of provisions in plans.

91ATLA

Page 1 of 7

THE BACK OF THIS FORM MUST NOT BE USED Land Use Victoria contact details: see www.delwp.vic.gov.au/property>Contact us

LANNING AND ENVIRONMENT ACT 1987

WYNDHAM PLANNING SCHEME

Permit No: WYP10107/17.18

Sheet: 2 of 8

Approved by: Caitlin Spratling WYNDHAM CITY COUNCIL

Date: 12 October 2021

Covenants: (continued)

Additional Definitions

Building Envelope

An area within each allotment (defined by particular allotment setbacks) where development of a dwelling is allowed subject to particular provisions of this document, the Planning Permit for the land and the Planning Scheme. Contained within the Building Envelope Plan.

Building Envelope Plan

The plan which is attached to this MCP and which shows the building envelopes, certain setbacks and other related matters for the allotments within the plan of subdivision.

Building Regulations

The regulations as contained within Building Regulations 2018 that apply to and control the built form of dwellings in Victoria.

DAP

DAP means the Design Assessment Panel appointed by Villawood Properties on behalf of the vendor, responsible for approving designs to be in accordance with this MCP.

Design Guidelines

Means the Alamora Design Guidelines as prepared by Villawood and in force at the time of DAP approval. Villawood may amend the Alamora Design Guidelines at its discretion.

Front street or Main Street frontage

Front Street means the street or road that forms the frontage to the lot concerned. Where there is more than one road which adjoins a lot or where it may be otherwise unclear, the Front Street may be identified by the letter "F" in the Building Envelope Plan or will be as agreed in writing by the DAP.

MCP

This Memorandum of Common Provisions.

Natural ground level

Natural ground level means the ground level after engineering works associated with the subdivision have been completed.

Plan of Subdivision

The Plan of Subdivision as registered and available at Land Registry, and if unregistered, available in the Contract of Sale.

Responsible Authority

The responsible authority for the Planning Scheme of the municipality, in this case Wyndham City Council.

Side Boundary

A boundary of a lot that runs between and connects the street frontage of the lot to the rear boundary of the lot.

Small Lot Housing Code

Lots identified as Type A or Type B on the Building Envelope Plans are lots to which the Small Lot Housing Code applies.

Street

Page 2 of 7

For the purposes of determining street setbacks, street means any road other than a lane, footway, alley or right of way.

APPROVED AMENDED PLAN
PLANNING AND ENVIRONMENT ACT 1987

WYNDHAW PLANNING SCHEME

91ATLA SMEC Ref: 2070s-03 Alamora Ver F

Permit No: WYP10107/17.18

Approved by: Caitlin Spratling WYNDHAM CITY COUNCIL

Date: 12 October 2021

Sheet: 3 of 8

THE BACK OF THIS FORM MUST NOT BE USED

Land Use Victoria contact details: see www.delwp.vic.gov.au/property>Contact us

Covenants: (continued)

Page 3 of 7

Villawood

Refers to Villawood Properties, the land developer acting on behalf of the vendor.

Covenants:

Preliminary

All Provisions not addressed in this Memorandum of Common Provisions (MCP) are as required in the current Building Regulations.

This MCP cannot be changed or amended unless with the written consent of the Responsible Authority.

Approved Building Envelopes

Any building on Lots 301 to 350 (both inclusive) within subdivision plan PS841640V / S3 must be contained within the building envelopes, associated profile diagrams and written notes contained therein.

Text of restrictions:

The registered proprietor or proprietors for the time being of a lot on Plan of Subdivision PS841640V / S3, his, her, their or its heirs, executors, administrators and transferees shall not at any time on the said lot or any part or parts thereof:

- Build or cause to be built or allow to be built or allow to remain standing more than one private dwelling-house (which expression shall include a house, apartment, unit or flat) prior to 31 December 2031;
- (ii) Build or cause to be built or allow to be built or allow to remain built a dwelling-house or any other improvements, or carry out, cause to be carried out or allow to be carried out any building or construction works on the lot prior to 31 December 2031 unless:
 - (A) copies of building plans, elevations, roof plan, site plan (incorporating set-back from all boundaries, building envelope, existing contours, proposed finished floor levels and site levels, all proposed driveways and paths, details of fences and outbuildings and landscaping) and schedule of external colours and materials ("plans") have been submitted to the Design Assessment Panel, at the address in the Design Guidelines (as amended from time to time); and the plans comply with the Design Guidelines and Building Envelopes that deal with all siting and
 - (B) other matters that would otherwise be regulated by Part 5 of the Building Regulations 2018 (or any superseding regulation), a copy of which can be obtained from the website at https://villawoodproperties.com.au/community/alamora; and
 - (C) the Design Assessment Panel or such other entity as may be nominated by the Design Assessment Panel from time to time has given its written approval to the plans prior to the commencement of works; and
 - (D) any building or construction works are carried out in accordance with the approved plans.
- (iii) Build or cause to be built or allow to be built or allow to remain any fencing:

(A) along a front street boundary; or

APPROVED AMENDED PLAN
PLANNING AND ENVIRONMENT ACT 1987

WYNDHAM PLANNING SCHEME

91ATLA SMEC Ref: 2070s-03 Alamora Ver F

Permit No: WYP10107/17.18

Sheet: 4 of 8
Approved by: Caitlin Spratling
WYNDHAM CITY COUNCIL

Date: 12 October 2021

THE BACK OF THIS FORM MUST NOT BE USED Land Use Victoria contact details: see www.delwp.vic.gov.au/property>Contact us

Covenants: (continued)

- (B) between the front street boundary and the building line; or
- (C) upon a side or rear boundary of a lot except a fence:
 - a. which is constructed of timber palings with exposed posts capped across the top of the palings; and
 - b. which does not exceed 1.8 metres in height excluding a screen erected to meet the requirements of Part 5 of the Building Regulations 2018 in relation to overlooking.

The foregoing restriction shall not apply during any period that the lot is being used as a display home, or any lot that is identified within the Building Envelope Plan as not applying to.

- Build or cause to be built or allow to be built or allow to remain standing any buildings constructed on a lot containing a building envelope that does not conform to the relevant building envelope as shown in the attached Building Envelope Plan.
- (v) Subdivide or cause to subdivide or allow to be subdivided the lot prior to 31 December 2031.

Notes on Restrictions

In the case of a conflict between the Building Envelope Plan or Profile Diagrams and these written notations, the specifications in the written notations prevail.

Expiry:

As set out in the Plan of Subdivision PS841640V / S3

APPROVED AMENDED PLAN **PLANNING AND ENVIRONMENT ACT 1987**

SMEC Ref: 2070s-03 Alamora Ver F

Permit No: WYP10107/17.18 Sheet: 5 of 8

Approved by: Caitlin Spratling

Date: 12 October 2021

91ATLA

Page 4 of 7

THE BACK OF THIS FORM MUST NOT BE USED

Land Use Victoria contact details: see www.delwp.vic.gov.au/property>Contact us

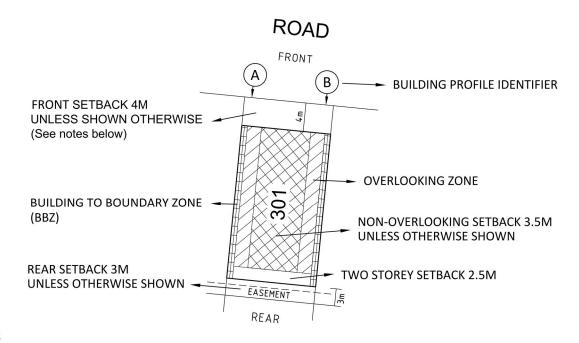
WYNDHAM CITY COUNCIL

Diagrams and plans:

BUILDING ENVELOPE PLAN

LEGEND

EXAMPLE OF TYPICAL BUILDING ENVELOPE SETBACKS



NOTATIONS

- The front and side setbacks are measured to the outermost walls of the buildings.
- Garages must be setback a minimum of 5.0m from the front street boundary unless otherwise noted.
- Walls less than 1.0m from the boundary must be within 200mm of the boundary.
- Two storey setback within the building envelope at the rear of the properties is 2.5m
- Building to Boundary Zone to one boundary only.

ADDITIONAL NOTATIONS (for Lots marked with *):

 With the exception of garages with access from a laneway, garages must be located or setback behind the front facade of the home.

Refer "Diagrams and Plans" in this document for further definitions.

Single Storey Building Envelope
Note: Garages must be setback a minimum 5m from main street frontage

Building to Boundary Zone

Overlooking Zone - Habitable room windows or raised open spaces are a source of overlooking

Non-Overlooking Zone - Habitable room windows or raised open spaces are not a source of overlooking

*

Double Storey Building Requirement

APPROVED AMENDED PLAN
PLANNING AND ENVIRONMENT ACT 1987

WYNDHAM PLANNING SCHEM

91ATLA SMEC Ref: 2070s-03 Alamora Ver F

Permit No: WYP10107/17.18

Approved by: Caitlin Spratling WYNDHAM CITY COUNCIL

Date: 12 October 2021

Sheet: 6 of 8

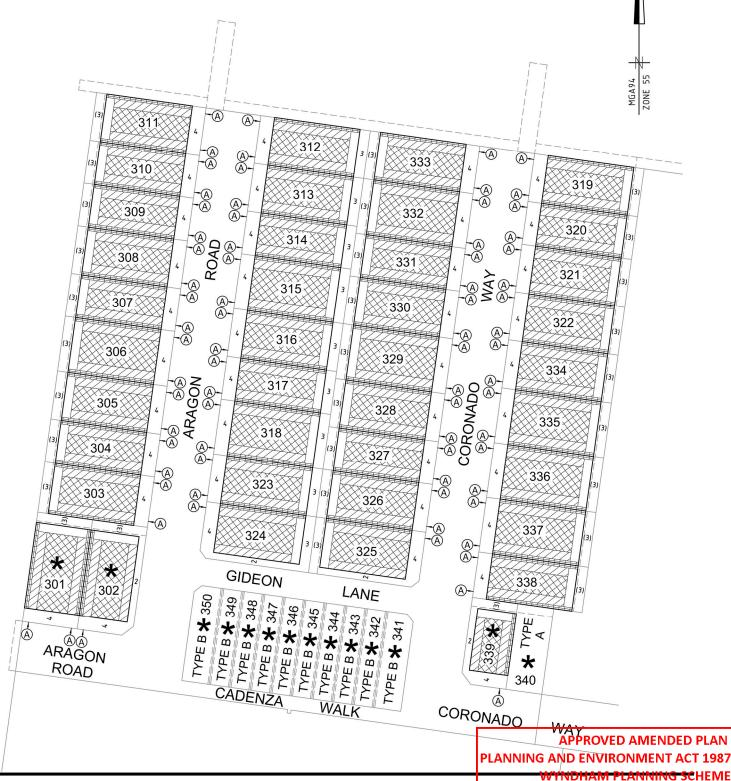
Page 5 of 7

THE BACK OF THIS FORM MUST NOT BE USED

Land Use Victoria contact details: see www.delwp.vic.gov.au/property>Contact us

NOTATIONS

- Where a profile when applied covers an easement, the portion of the profile within the easement cannot be considered for approval / built upon. This may vary in the circumstances where building on the easement receives prior written consent by the relevant authority.
- The Building Envelopes on this plan are shown enclosed by continuous thick lines.
- Profile type (A) is contained in "Profile Diagram" in this document.
- TYPE A denotes Small Lot Housing Code Type A
- TYPE B denotes Small Lot Housing Code Type B



91ATLA

Page 6 of 7

THE BACK OF THIS FORM MUST NOT BE USED

Land Use Victoria contact details: see www.delwp.vic.gov.au/property>Contact us

SMEC Ref: 2070s-03 Alamora Ver F

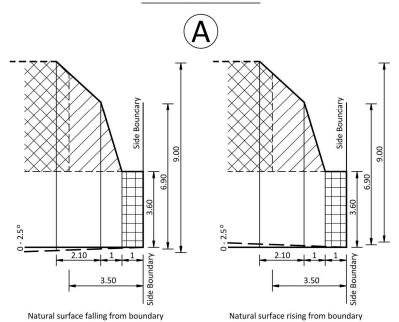
Permit No: WYP10107/17.18

Approved by: Caitlin Spratling WYNDHAM CITY COUNCIL

Date: 12 October 2021

Sheet: 7 of 8

PROFILE DIAGRAM



APPROVED AMENDED PLAN
PLANNING AND ENVIRONMENT ACT 1987

MYNIDHAM PHANNING SCHEME

SMEC Ref: 2070s-03 Alamora Ver F

Permit No: WYP10107/17.18

Sheet: 8 of 8 Approved by: Caitlin Spratling

WYNDHAM CITY COUNCIL
Date: 12 October 2021

91ATLA

Page 7 of 7

THE BACK OF THIS FORM MUST NOT BE USED

Land Use Victoria contact details: see www.delwp.vic.gov.au/property>Contact us