
Williams Walk - Stage 1, Rockbank

Level 1 Inspection & Testing Report

Reference: 1120 0273-1



Prepared for:

Bitu-Mill

June 2022



Document Control Record

Prepared by:

A&Y Associates Pty Ltd

ABN 92 614 244 665

5/16 Network Drive

Truganina, VIC 3029

T: (03) 8754 8325

E: info@ayassociates.com.au

W: www.ayassociates.com.au

Docume	nt control							
Report title		Level 1 Inspection &	Level 1 Inspection & Testing					
Project reference number		1120 0273-1	1120 0273-1					
Client		Bitu-Mill						
Contact name		Fromsa Ahmed						
Contact number		0486 000 128						
Contact e-mail		fromsa.ahmed@bild.group						
Revision	Date	Descriptions/Status Author Reviewer A			Approver			
0	07/06/2022	First Issue	В Ми	A Tan	A Tan			

Approver

Alvin Tan

(BE Civil and Infrastructure), MIEAust

Senior Geotechnical Engineer

E: alvin@ayassociates.com.au | M: 0449 288 338



Disclaimer

The findings and conclusions contained in this report are made based on site conditions that existed at the time this work was conducted. The conclusions present in this report are relevant to the conditions of the site and the state of legislation currently enacted as at the date of this report.

Findings and conclusions are made assuming that the soil, groundwater, geological and chemical conditions detailed within this report are accurate and remain applicable to the site at the time of writing. No other warranties are made or intended.

A&Y Associates (A&Y) Pty Ltd has used a degree of skill and care ordinarily exercised by reputable members of our profession practicing in the same or similar locality.

A&Y does not make any representation or warranty that the conclusions in this report will be applicable in the future as there may be changes in the condition of the site, applicable legislation or other factors that would affect the conclusions contained in this report.

This report has been prepared exclusively for use by our client. This report cannot be reproduced without the written authorisation of A&Y and then can only be reproduced in its entirety.

Applicability

This report has been prepared for the benefit for our client with respect to the particular brief given to us and it may not be relied upon in other contexts or for any other purpose without our prior review and agreement.

No responsibility for this report will be taken by A&Y if it is altered in any way, or not reproduced in full.

Contents

1	Introduction	3
2	Project Summary	3
3	Project Specifications	4
4	Subgrade Assessment	5
5	Earthworks	5
6	Fill Material	5
7	Testing	6
8	Finished Surface Levels	6
9	Exclusion	6
10	Conclusion	7
Αp	pendix A - Site Plan	8
Αpı	pendix B – Test Locations	10
Αp	pendix C – Test Results Summary	12
Apı	pendix D – NATA Test Results	14

1 Introduction

This report presents the results of the Level 1 Inspection and Testing for the construction of the fill platforms located in Williams Walk - Stage 1, Rockbank.

2 Project Summary

It is understood that Bitu-Mill require the fill platforms within Williams Walk - Stage 1, Rockbank to be constructed under Level 1 Inspection and Testing undertaken by a Geotechnical Inspection and Testing Authority (GITA).

Level 1 Inspection and Testing, as defined in AS3798-2007 "Guidelines on Earthworks for Commercial and Residential Development," provides for full time inspection of the construction of controlled fill and field and laboratory testing in accordance with AS1289 "Methods of Testing Soils for Engineering Purposes".

The Level 1 inspection was undertaken by a Geotechnician from A&Y on **25th August 2021**.

This report is applicable for fill placed by Bitu-Mill for the following lots located in Williams Walk - Stage 1, Rockbank, as shown in Appendix A – Site Plan.

- Lot 79 84
- Loy 93 99
- Lot 174
- Lot 158 159
- Lot 181 182

3 Project Specifications

Specifications have been provided (Ref: Drawing R100-Rev0 prepared by Creo Consultants Pty Ltd and Geotechnical Investigation Report G4348.1 AA prepared by GroundScience) for the construction works in Williams Walk - Stage 1, Rockbank. The supervision and inspections were performed based on the project specifications and AS3798. A short summary of the requirements is provided below:

- Material to be used for fill construction shall satisfy the requirements of AS3798-2007 "Guidelines on Earthworks for Commercial and Residential Developments". Material used shall be free of:
 - Organic soils, such as topsoils, severely root affected subsoil and peat;
 - o Contaminated soils;
 - Materials which undergo volume change or loss of strength when disturbed and exposed to moisture;
 - o Silts, or materials that have deleterious engineering properties of silt;
 - Fill that contains wood, metal, plastic, boulders, or other deleterious material, in sufficient proportions to affect the required performance of fill:
 - The maximum particle size of any rocks or other lump within the layer has not exceeded two-thirds (2/3) of the compacted layer thickness.
- The fill is to be moisture conditioned to a moisture ratio of 90% 120% of standard compaction;
- The fill material shall not contain greater than 20% by volume of particles coarser than 37.5mm and no particle over 100mm in any dimension;
- Compaction to achieve a dry density ratio of at least 95% Standard, as the project was classified as Residential.

4 Subgrade Assessment

The subgrade was assessed by A&Y Associates following the topsoil removal and before any fill was placed. The subgrade assessment was undertaken on the **25**th **August 2022** as mentioned in report 1120 0273-1 (SSI1).

The exposed subgrade material comprised natural silty clay. No wet or soft patches were found during the inspection. No evidence of deleterious material was found during the inspection.

5 Earthworks

The earthworks for this project included stripping of topsoil, removing of tree roots, proof rolling the subgrade and placement and compaction of fill to construct engineered platforms.

Based on design plans and site inspection, it appears that the fill thickness placed is approximately 200mm. The fill layers or thickness nominated in this report are provided as a guide on the amounts of fill placed and do not necessarily reflect an accurate survey of the fill levels.

6 Fill Material

The fill material used for the platform consisted of site derived material. The material was predominantly comprising of Silty Clay with gravel.

7 Testing

Field density testing was undertaken on the compacted fill at a frequency of a minimum of 3 tests per lot (AS3798 Table 8.1).

Tests were performed using a Nuclear Density Gauge for field density determination as per AS 1289.5.8.1. Testing was completed at a minimum rate of 3 field density tests per day's production based on the minimum requirements of AS 3798-2007 and taken from each layer of fill placed.

A total of 3 field density tests were performed during the earthworks. All of the test results met the specified compaction requirement of 95% Standard Compaction.

The locations of the 3 field density tests are shown in Appendix B – Test Locations. A summary of the test results obtained from the field density testing is presented in Appendix C – Test Results Summary. The laboratory test reports of the field density tests are presented in Appendix D – NATA Test Results.

8 Finished Surface Levels

It should be noted that even though the final fill layer meets the specification requirements, over time, the material may be subject to adverse weather conditions resulting in either surface softening or drying and cracking. The top 150mm – 200mm of the fill will deteriorate with time and should be considered by the foundation engineer.

9 Exclusion

A&Y Associates was not involved in monitoring and testing the following works and as such are not included in the Level 1 report.

- Any trenches excavated and backfilled on site for the installation of underground services such as sewers, electrical conduits, water mains etc.
- Footpaths in front of the lots that may be excavated and filled after the Level
 1 supervision conducted by A&Y Associates.
- Uncontrolled fill and topsoil that may have been placed as part of the landscaping of the site following the completion of the engineered fill construction.

10 Conclusion

On the completion of the earthworks and after analysing the materials used, it has been concluded that the filling procedure conducted by Bitu-Mill appears to be consistent with the requirements of AS 3798 in regards to the placement of fill materials on a project under Level 1 Supervision and in accordance with the project specification as provided to A&Y Associates.

Appendix A - Site Plan

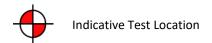


PROJECT:	CLIENT:
Williams Walk – Stage 1 (Level 1)	Bitu-Mill
LOCATION:	PROJECT No:
Rockbank	1120 0273-1

SITE PLAN SKETCH—NOT TO SCALE



Appendix B – Test Locations





PROJECT:	CLIENT:
Williams Walk – Stage 1 (Level 1)	Bitu-Mill
LOCATION:	PROJECT No:
Rockbank	1120 0273-1

SITE PLAN SKETCH—NOT TO SCALE



<u>Appendix</u>	C – Test	Results S	<u>Summary</u>

Project No	0	1120 0273-1		Client	Bitu-mill					
Project Na	ject Name Williams Walk - Stage 1		Specification		Density Ratio ≥ 95% of Peak Wet Density					
Location		Rockbank			Specification		Density Ratio 2 95% of Peak Wet Density			
Test No	Retest of Test	Date	Location	Layer	Oversize	Density Ratio	Moisture Ratio	Moisture Variation	Pass / Fail	Retest
#	#		Lot #	#	%	%	%	%		Pass / Fail
1	-	25/08/2021	-	1	5.1	98.0	97.0	-0.5	Pass	-
2	-	25/08/2021	-	1	5.2	97.5	98.0	-0.5	Pass	-
3	-	25/08/2021	-	1	5.1	97.5	96.0	-1.0	Pass	-



^{**} Negative (-) value indicates that the field moisture content is drier than the optimum moisture content (OMC)

^{**} Positive (+) value indicates that the field moisture content is wetter than the optimum moisture content (OMC)

<u>Appendix</u>	D – NATA	Test Results



Field Density Test Results AS1289.5.7.1

A & Y Associates Pty Ltd 5/16 Network Drive Truganina VIC 3029 PH: 0400 413 531 info@ayassociates.com.au

David Burns

30/08/2021

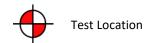
Date:

Client:		Bitu-Mill				Job No:	BTU1830
Project:		Williams Walk -	- Stage 1 (Level	1)		Report:	1
Location:		Rockbank					
	ı						
Sample No		1	2	3			ļ
Date Tested		25/08/2021	25/08/2021	25/08/2021			
Time Tested		PM	PM	PM			
	ı						
Test Location		Refer	Refer	Refer			
		to	to	to			
		Plan	Plan	Plan			
Level/Layer		Layer 1	Layer 1	Layer 1			
Layer Thickness	mm	200	200	200			
Test Depth	mm	175	175	175			
Field Wet Density	t/m³	1.78	1.79	1.80			
Field Moisture Content	%	21.3	20.6	22.6			
Material:		Situ Derived Clay Fill	Situ Derived Clay Fill	Situ Derived Clay Fill			
	•						-
Oversize Material	WET, %	5.1	5.2	5.1			
Sieve Size	mm	19	19	19			
Peak Converted Wet Density	t/m³	1.80	1.81	1.82			
Optimum Moisture Content	%	22	21	23.5			
	ı						
Moisture Ratio	%	97	98	96			
Moisture Variation	%	-0.5	-0.5	-1.0			
from OMC	0/	Drier	Drier 07 F	Drier 07 F			
Density Ratio	%	98.0	97.5	97.5			
Specification:	95% STD				Test Selection:		N/A
Notes:	1120 0273	-1 (SI01)					
Test Method	AS1289 5.8	8.1, 5.7.1, 2.1.1, 1.1			Sampling Method:	AS 1289 1	1.2.1 6.4(b)
NATA		dited Laboratory No. 2	20172 1SO/IEC 17025 - Test	ting	Approved Signatory:	2	
	The results of tests, calibrations and/or measurements included					David	d Dirima

in this document, are traceable to Australian / National Standards

WORLD RECOGNISED
ACCREDITATION







PROJECT:	CLIENT:	DATE:	
Williams Walk – Stage 1 (Level 1)	Bitu-Mill	25/08/2021	l
LOCATION:	PROJECT No:		
Rockbank	1120 0273-1 (SI01)	SITE PLAN SKETCH—NOT TO SCALE	1
			i

